GUIDELINES FOR REDUCING IMPACTS TO WILDLIFE FROM WIND ENERGY DEVELOPMENT IN ARIZONA

Arizona Game and Fish Department

May 2009



ABSTRACT

These *Guidelines* provide information to help reduce impacts to bats and birds from wind energy development in Arizona. They include recommendations on: 1) preliminary screening of proposed wind energy projects, 2) pre-construction study design and methods, 3) assessing direct, indirect, and cumulative impacts to bats and birds in accordance with state and federal laws, 4) developing avoidance and minimization measures, 5) establishing appropriate mitigation, and 6) post-construction operations monitoring, analysis, and reporting methods.

ACKNOWLEDGEMENTS

These *Guidelines* are closely based on the guidelines: "California Energy Commission and California Fish and Game, 2007. California Guidelines for Reducing Impacts to Birds and Bats from Wind Energy Development. Commission Final Report. California Energy Commission, Renewables Committee, and Energy Facilities Siting Committee, and California Department of Fish and Game, Resources Management and Policy Division. CEC-700-2007-008-CMF". The authors would like to thank the California Energy Commission and California Department of Fish and Game for the approval to use their guidelines to create this document.

DISCLAIMER

The Arizona Game and Fish Department (AGFD), its employees, contractors, and subcontractors make no warrant, express or implied, and assume no legal liability for the information in this report; nor does any party represent that the use of this information will not infringe upon privately owned rights. This report has been reviewed and endorsed by AGFD as guidance. The recommendations and protocols discussed in this report are intended to be guidance for developers and local permitting agencies to avoid, minimize, or mitigate their impacts to Arizona's wildlife. These *Guidelines* are voluntary and are not intended to implement, replace, duplicate, interpret, amend, or supplement any current statute or regulation. Adherence to these *Guidelines* does not ensure compliance with any local, state, or federal statute or regulation, nor does failure to follow these *Guidelines* necessarily imply a violation of state laws.

Please cite this report as follows:

Arizona Game and Fish Department. 2008. Guidelines for Reducing Impacts to Wildlife from Wind Energy Development in Arizona.

TABLE OF CONTENTS

EXECUTIVE SUMMARY	4
INTRODUCTION	5
CHAPTER 1: WILDLIFE PROTECTION LAWS AND THE PERMITTING PRO Initiating the Permitting Process	
Navigating Local, State, and Federal Laws	
CHAPTER 2: PRELIMINARY SITE SCREENING	
Reconnaissance Site Visit, Meteorological Tower Construction, and Initial Biological Assessment	
Data Resources for Biological Information	16
Framework for Determining Bat and Bird Study Effort (Categories)	17
Reporting	20
CHAPTER 3: PRE-CONSTRUCTION SURVEY PROTOCOLS	
Developing a Pre-construction Study Plan	
Nocturnal Bat Survey Methods	23
Table 1. Nocturnal Bat Survey Techniques for Pre-Construction Studies	
Diurnal Bird Survey Methods	
Table 2. Diurnal Bird Survey Techniques for Pre-construction Studies	
Reporting	
CHAPTER 4: IMPACT ASSESSMENT AND MITIGATION	
Evaluation and Determination of Impacts	
Impact Assessment Approaches	
Avoiding or Minimizing Impacts	
Mitigation	
Operations Impact Mitigation and Adaptive Management	45
CHAPTER 5: POST-CONSTRUCTION MONITORING AND REPORTING	47
Post-construction Monitoring	47
Determining Bat and Bird Abundance and Behavior During Operations	48
Carcass Searches	
Table 3. Bat Survey Techniques for Post-Construction Monitoring	
Table 4. Diurnal Bird Survey Techniques for Post-Construction Monitoring	
Reporting	53
REFERENCES	55
APPENDIX A: CONTACT INFORMATION FOR THE ARIZONA GAME AND FISH DEPAI	RTMENT
HEADQUARTERS AND REGIONS	62
ADDENIDIV D. GOVERAGE MEODIALEVON FOR VALEER GEARED FIGH AND MUNDI HER	
APPENDIX B: CONTACT INFORMATION FOR UNITED STATES FISH AND WILDLIFE	
ECOLOGICAL SERVICES OFFICES WITH JURISDICTION IN ARIZONA	63
APPENDIX C: GUIDELINES FOR INSTALLATION AND MONITORING OF METEOROL	OGICAL
TOWERS AND THEIR ASSOCIATED INFRASTRUCTURE	64
APPENDIX D: REPORTING MONITORING DATA	

EXECUTIVE SUMMARY

These *Guidelines* are recommendations and protocols to be used by wind energy developers and local permitting agencies in Arizona, and as a resource for other parties involved in the permitting process. Local governments are encouraged to integrate the recommended study methods described herein with biological resource information and research unique to their region. The Arizona Game and Fish Department (AGFD), acting on behalf of the Arizona Game and Fish Commission, encourage the use of the *Guidelines* for the biological assessment, mitigation, and monitoring of wind energy projects in Arizona.

This document provides a science-based approach for assessing the potential impacts a wind energy project may have on bat and bird species and includes suggested measures to avoid, minimize, and mitigate identified impacts. The focus is primarily on bat and bird species because they are most likely to be affected by wind energy development. However, wind energy development can also impact other wildlife; therefore, general guidance to avoid, minimize, and mitigate these impacts is covered in <u>Chapter 4</u>.

The document is organized around five basic project development steps:

- 1. Determine wildlife protection laws and the permitting process.
- 2. Gather preliminary information and conduct site screening.
- 3. Collect pre-construction data using standardized monitoring protocol.
- 4. Identify potential impacts to wildlife and mitigation.
- 5. Collect post-construction monitoring data using a standardized monitoring protocol.

Information in the *Guidelines* was specifically designed to employ adaptive management to address local and regional concerns and site-specific conditions. This information includes: frequency and type of bat and bird use, terrain, and the availability of scientifically accepted data from nearby sources. Decisions on the intensity of survey effort need to be made in consultation with AGFD.

The *Guidelines* do not duplicate or supersede any/or other legal requirements. This document does not mandate or limit the types of studies, mitigation, or alternatives an agency may decide to require.

INTRODUCTION

The purpose of the *Guidelines for Reducing Impacts to Wildlife from Wind Energy Development in Arizona (Guidelines)* is to outline Arizona Game and Fish Department's (AGFD) recommendations to lessen the potential impacts on wildlife by: 1) describing methods to assess and evaluate wildlife activity at proposed wind projects, 2) design pre-construction and postconstruction monitoring plans, and 3) develop avoidance and mitigation measures. Using these *Guidelines* will promote scientifically sound cost-effective study designs, produce comparable data among studies within Arizona, allow for analyses of trends and patterns of impacts at multiple sites, and improve the ability to estimate and resolve impacts to wildlife populations locally and regionally.

This document focuses primarily on bat and bird species because those species have been highly impacted by wind energy development. However, wind energy development may impact other wildlife species as well. For example, pronghorn antelope are particularly sensitive to human-caused habitat modifications and fragmentation (e.g. roads, mechanical movement) and they are listed as an AGFD Species of Greatest Conservation Need. General guidance to avoid, minimize, or mitigate these impacts are covered in <u>Chapter 4</u>.

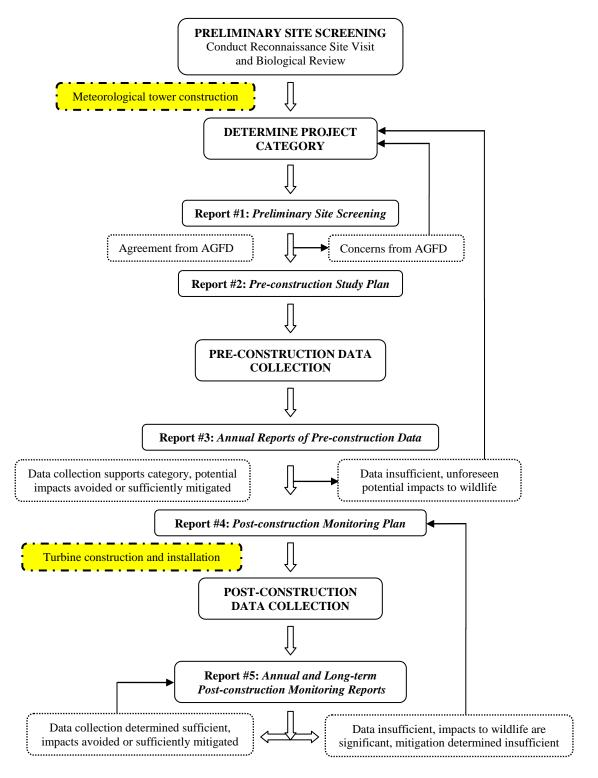
Organization of the Document

The *Guidelines* are split into five chapters:

- Chapter 1, "Wildlife Protection Laws and The Permitting Process," offers information on wildlife protection laws to facilitate completion of the permit process.
- Chapter 2, "Preliminary Site Screening," discusses the actions a developer should take to assess the biological resources of a potential wind energy project and to determine which studies would adequately evaluate the impacts on bats and birds.
- Chapter 3, "Pre-construction Survey Protocols," offers standardized survey methods, protocols, and recommendations for conducting the studies identified by preliminary site screening.
- Chapter 4, "Impact Assessment and Mitigation," discusses how to assess impacts discovered during the pre-construction studies and suggests avoidance and mitigation measures to incorporate into the planning and construction of the wind energy project.
- Chapter 5, "Post-construction Monitoring and Reporting," recommends standardized survey and monitoring techniques for collecting, interpreting, and reporting bat and bird fatalities and wildlife use data after construction.

Within each Chapter is a reporting requirement. Reporting is crucial to assess if: 1) wind projects have undergone accurate methods of understanding the effects on biological resources in the area, 2) whether the impacts can be avoided and/or minimized, and 3) whether mitigation measures are appropriate. Monitoring reports are most useful when they follow a standard scientific reporting format and provide sufficient detail to allow agency and peer reviewers the ability to evaluate the methods used, understand the basis for conclusions, and independently assess conclusions. Thus, AGFD recommends permitting agencies and/or project proponents draft separate reports for each Chapter. This information can also be found in Appendix D.

WIND GUIDELINES FLOWCHART



Where to Submit Reports

All reports should be submitted to the AGFD's Project Evaluation Program (PEP) by email at pep@azgfd.gov, or mailed to:

Arizona Game and Fish Department Project Evaluation Program - WMHB 5000 W. Carefree Highway Phoenix, AZ 85086-5000

The Future of This Document

These *Guidelines* reflects the current state of knowledge about the impacts of wind energy development on bats and birds. AGFD will continue to update and revise portions of the document as new research findings and user feedback suggests the current recommendations may need revision. For questions about this document or to contribute information to the current body of knowledge, please contact the PEP at (623) 236-7600.

CHAPTER 1: WILDLIFE PROTECTION LAWS AND THE PERMITTING PROCESS

Various federal, state, and local laws regulate the permitting requirements for wind energy development in Arizona. This chapter clarifies the permitting process and offers suggestions for completing the process by:

- Providing an understanding of the regulatory framework of environmental laws and processes governing siting and permitting.
- Providing an understanding of the agencies and other stakeholders who should be engaged in the process.
- Encouraging consistent use of pre-construction assessment methods to assess impacts and develop mitigation.

With the exception of wind energy development occurring on federal and state lands, compliance with these *Guidelines* is voluntary, but all native wildlife are protected under state law (see *State Laws*). AGFD strongly encourages adherence to these *Guidelines* to ensure impacts to wildlife populations are minimized from wind energy development and operations. Although it is not possible to absolve individuals and entities from liability for unlawfully taking wildlife under state law, AGFD will take compliance with these guidelines into consideration when considering law enforcement action. AGFD also encourages those involved in wind energy development to follow the recommendations set forth by the U.S. Fish and Wildlife Service (USFWS) in their *'Interim Guidelines to Avoid and Minimize Wildlife Impacts from Wind Turbines'* (USFWS 2003) as they have similar prosecutorial discretion for species protected under federal laws.

Initiating the Permitting Process

Permitting decisions are made by the appropriate land management agency dependant on project location. We encourage all permitting authorities to adopt these *Guidelines* as part of the permit requirements. Examples of permitting requirements for wind development include the following:

- Private lands require a county or city land use permit. Permittees should contact the appropriate county/city early in the process to determine if there are standard conditions for addressing natural resource impacts. Compliance with these *Guidelines* during the permitting process is recommended, but is at the discretion of the county/city to require within their permit.
- Arizona State Trust Lands require a permit (e.g., commercial lease or right-of-way) from the Arizona State Land Department (ASLD) and a land use permit from the appropriate county. ASLD is required to consult with AGFD on all projects per an inter-agency Memorandum of Understanding. AGFD will recommend adherence to these *Guidelines*.
- Federal lands are governed by the federal land management agency where the development is being proposed. Each federal agency has its own permitting process which is subject to their laws, regulations, and policies, as well as the National

Environmental Policy Act (NEPA). Through NEPA, federal agencies must make diligent efforts to involve the public in preparing and implementing their NEPA procedures [40 CFR 1506.6(a)]. This includes coordination with the States and adherence to these *Guidelines* as well as the USFWS Guidelines (USFWS 2003) will be recommended.

• Tribal lands fall under the jurisdiction of the tribal authority, and do not require AGFD consultation. However, AGFD encourages coordination where projects are adjacent to other federal, state, or private lands. Projects proposed on non-tribal lands owned or leased by tribes follow similar consultation procedures as projects proposed on private or state lands.

Permitting agencies and project proponents should consult with AGFD to identify any potential impacts to Special Status Species and other wildlife in the project area. AGFD consultations typically follow these steps:

- 1. The permitting agency or project proponent obtains a Special Status Species List from the <u>Arizona On-line Review Tool</u> or through the AGFD Project Evaluation Program (PEP).
- 2. The permitting agency or project proponent initiates an AGFD project review through PEP. PEP provides policy, technical and environmental law compliance guidance and oversight, and coordinates an internal review of land use projects affecting fish and wildlife resources in Arizona. PEP will advise the permitting agency or project proponent if coordination with the USFWS and/or AGFD is likely necessary to avoid, minimize, or mitigate wildlife impacts.
- 3. AGFD encourages permitting agencies and project proponents to continue coordination throughout the preliminary site screening, pre-construction assessment, impact analysis and mitigation, and operations monitoring and reporting phases.

Federal and state wildlife laws can influence project siting and operations. For example, wind energy projects which have the potential to "take" federally listed or protected species are subject to permitting requirements under the Endangered Species Act (ESA), the Migratory Bird Treaty Act (MBTA), and the Bald and Golden Eagle Protection Act (BGEPA). In addition, there are Arizona state laws protecting wildlife and their habitats (see below). Project proponents and permitting agencies should be familiar with these laws during the permitting process to ensure impacts to wildlife are minimized and/or mitigated for in order to avoid violating state and federal law.

The permitting agency and project proponent should coordinate frequently with AGFD and USFWS throughout the process, and particularly during development of permit conditions. Permitting agencies should structure permit conditions to clearly define the obligations of the developer and to establish triggers for mitigation beyond what is required upon project approval. Requirements for additional mitigation may include contributions to AGFD for research.

Involving and Communicating with Regulatory Agencies and Stakeholders

Project proponents should contact permitting agencies, landowners, AGFD, and USFWS early in the permitting process to obtain critical input on site development decisions, including any surveys that must be completed before permits may be issued and construction may begin. In addition, initiating pre-construction surveys early will help to avoid unnecessary delays during permitting (particularly in cases where NEPA compliance documentation is required).

Navigating Local, State, and Federal Laws

County Ordinances / Regulations

Some Arizona counties are presently considering the adoption of wind resource policies as part of their general plans or zoning ordinances. These future wind resource policies would create county siting and zoning regulations to establish areas where wind development could potentially be located. However, all counties currently (August 2008) permit wind development through a Conditional Use Permit. This county permit allows a wind energy project to operate under existing zoning ordinances so long as certain conditions (e.g. setbacks, height, noise, safety, aesthetics, wildlife protections) are met. Some county general plans include language, or direct planning staff to work with local, state, and federal agencies to ensure wind energy projects avoid, minimize, and mitigate direct impacts to fish, wildlife, and botanical resources wherever practicable. Some county general plans address assessment of impacts to wildlife and other natural resources, but none provide specific guidance on studies or programs necessary to quantify, mitigate, or monitor such impacts. The creation of these *Guidelines* is intended to fill this void in the planning/permitting process.

AGFD Policy

Although AGFD enforces Arizona's state wildlife laws, AGFD is not a permitting authority for wind energy development. Rather, AGFD makes recommendations to avoid, minimize and/or mitigate impacts to wildlife, and elects to support or oppose wind energy projects in consultation with the permitting agency. In making a decision to support or oppose a project, AGFD uses its *Wildlife and Wildlife Habitat Compensation Policy* (Commission Policy A2.16, Department Policy I2.3, authorized under A.R.S. 17-211) and its biological expertise to analyze impacts to wildlife from the proposed project activities. AGFD recommends project proponents follow this policy.

The *Wildlife and Wildlife Habitat Compensation Policy* guides the agency in evaluating habitat loss from development projects such as wind energy. This policy requires AGFD to work with developers and permitting agencies to develop adequate mitigation plans for habitat losses resulting from land and water projects. Criteria used to identify general mitigation goals fall into four categories (not to be confused with the Project Categories defined in Chapter 2):

• **Resource Category I**: Habitats in this category are of the highest value to Arizona Wildlife species and are irreplaceable on a statewide or regional basis. <u>Goal</u>: No loss of existing in-kind habitat value.

<u>Guideline</u>: All potential losses of existing habitat values will be prevented. Insignificant changes may be acceptable provided they will have no significant cumulative impacts.

• **Resource Category II**: Habitats in this category are of high value for Arizona wildlife and are relatively scarce or becoming scarce on a statewide or regional basis.

<u>Goal</u>: No net loss of existing habitat value, while minimizing loss of in-kind value.

<u>Guideline</u>: Losses be avoided or minimized. If significant losses are likely to occur, AGFD will recommend alternatives to immediately rectify, reduce, or eliminate these losses over time.

• **Resource Category III**: Habitats in this category are of high to medium value for Arizona wildlife and are relatively abundant.

<u>Goal</u>: No net loss of habitat value.

<u>Guideline</u>: AGFD will recommend ways to minimize or avoid habitat losses. Anticipated losses will be compensated by replacement of habitat values in-kind, or by substitution of high value habitat types, or by increased management of replacement habitats, so no net loss occurs.

• **Resource Category IV:** Habitats in this category are of medium to low value for Arizona wildlife, due to proximity to urban development or low productivity associated with these sites.

<u>Goal:</u> Minimize loss of habitat value.

<u>Guideline:</u> AGFD will recommend ways to avoid or minimize habitat losses.

State Laws

Arizona State Statutes and AGFD Commission Policies have been established to maintain, protect, restore, and enhance fish and wildlife populations and their habitats. Project proponents should be familiar with these statutes and policies to ensure their projects are consistent with the intent of these laws and policies. Several Arizona state statutes and AGFD Commission policies, some of which are discussed below, are relevant to wind energy projects. Violation of these laws or other policies can result in criminal prosecution and/or civil liability.

- Pursuant to A.R.S. § 17-102, wildlife is the property of the state, and can be taken only as authorized by the Arizona Game and Fish Commission.
- "Wildlife" is defined in A.R.S. § 17-101(A)(22) as "all wild mammals, wild birds, and the nest or eggs thereof, reptiles, amphibians, mollusks, crustaceans, and fish, including their eggs or spawn."
- "Take" is defined in A.R.S. § 17-101(A)(18) as "pursuing, shooting, hunting, fishing, trapping, killing, capturing, snaring or netting wildlife or the placing or using of any net or other device or trap in a manner that may result in the capturing or killing of wildlife."
- It is unlawful to "take, possess, transport, buy, sell or offer or expose for sale wildlife except as expressly permitted" under A.R.S. § 17-309(A)(2)..
- A.R.S. § 17-235 authorizes the Arizona Game and Fish Commission to regulate the taking of migratory birds in accordance with the MBTA, described below.
- Under A.R.S. § 17-236(A), "it is unlawful to take or injure any bird or harass any bird upon its nest, or remove the nests or eggs of any bird, except as may occur in normal horticultural and agricultural practices and except as authorized by commission order",

 No state or federal lands can be closed to hunting or fishing without the consent of the Arizona Game and Fish Commission, and no person may lock a gate blocking access to state lands pursuant to A.R.S. § 17-304 and Arizona Administrative Code R12-4-110. Permittees should contact the AGFD Ombudsman at AGFD Headquarters for information regarding filing a petition with the Arizona Game and Fish Commission where a project requires the closure of state or federal lands to hunting or fishing.

Federal Laws

The following federal laws apply to protecting wildlife from the impacts of wind energy development. For more detailed information on federal laws and guidelines, refer to the USFWS *Interim Guidelines to Avoid and Minimize Wildlife Impacts from Wind Turbines* (2003).

- The National Environmental Policy Act and the regulations promulgated there under (42 • U.S.C. § 4321, et seq., 40 CFR § 1500.1, et seq.) require the federal government to assess the environmental impacts of any "federal action," which includes actions undertaken (1) on federal land, (2) by a federal agency, (3) with federal funds, or (4) where the federal government will be issuing a permit. In some cases, federal agencies must prepare detailed Environmental Impact Statements or Environmental Assessments assessing the environmental impact of, and alternatives to, federal actions significantly affecting the environment. An example of a wind energy project falling under NEPA jurisdiction would be the proposed placement of wind turbines or associated transmission lines on U.S. Forest Service or Bureau of Land Management land. NEPA requires federal agencies to cooperate with state and local agencies in analyzing environmental impacts of proposed federal actions. More details on NEPA can be found at http://www.nepa.gov/nepa/regs/nepa/nepaeqia.htm
- The Endangered Species Act, 16 U.S.C. §1531, et seq., provides for the conservation of ecosystems upon which threatened and endangered species of fish, wildlife, and plants depend. The ESA, among many other things: 1) authorizes the determination and listing of species as endangered or threatened; 2) prohibits unauthorized taking, possession, sale, and transport of endangered species (including land-use activities that "harm" or "harass"); and 3) authorizes the assessment of civil and criminal penalties for violating the Act or regulations. ESA authorizes permits for the take of protected species if the permitted activity is for scientific purposes, is to establish experimental populations, or is incidental to an otherwise legal activity. Section 7 of the ESA requires federal agencies to insure that any action authorized, funded or carried out by them is not likely to jeopardize the continued existence of listed species or modify their critical habitat. More information on the ESA can be found at http://www.fws.gov/endangered/policy/index.html.
- Migratory Bird Treaty Act, 16 U.S.C. § 703, *et seq.*, prohibits taking, killing, possessing, transporting, and importing of migratory birds, including their eggs, parts, and nests, except when specifically authorized by USFWS. Slightly more than 400 species of birds that are protected by the MBTA are either resident or at least occur annually in Arizona during certain seasons of the year (winter, summer, or during migration). The MBTA authorizes permits for some activities, including but not limited to scientific collecting, depredation, propagation, and falconry. No permit provisions are available for incidental take for any project-related incidental take, including take associated with wind energy

development. For more information on the MBTA, go to <u>http://www.fws.gov/permits/mbpermits/regulations/mbta.html</u>.

• Bald and Golden Eagle Protection Act, 16 U.S.C. §668, *et seq.*, protects the bald eagle and the golden eagle by prohibiting, except under certain specified conditions, the take, possession, and commercial use of such birds. More information on the BGEPA can be found at <u>http://www.fws.gov/laws/lawsdigest/baldegl.html</u>.

Federal wildlife protection laws prohibit most instances of take, although each law may provide for exceptions. Under these laws, unauthorized take may be penalized, even if the offender had no intent to harm a protected species. Direct consultation with the USFWS should occur early in the project development process to ensure each project is reviewed and permitted appropriately under these federal laws. When the project occurs on federal lands, the Federal land management agency is responsible for this consultation.

CHAPTER 2: PRELIMINARY SITE SCREENING

Wind energy developers need information to assess the biological sensitivity of the proposed project site early in the development process. This preliminary information gathering, or site screening, consists of a reconnaissance field survey and data collection from databases, federal and state agencies, and local experts. This information is used to identify species potentially at risk and the impact questions that must be addressed. Site screening is the first step in determining the kinds of studies developers will need to conduct and allows the project proponent the opportunity to seek a different site if significant, unavoidable impacts seem likely despite careful turbine siting.

This section is intended to provide guidance to wind energy developers to determine the biological significance of a site. It also includes recommendations on developing a scientific pre-construction study and assessing the level of effort required for such studies. For more information regarding the scope and nature of wildlife issues associated with wind energy projects, developers and project biologists should reference the Wildlife Society's Technical Review: *Impacts of Wind Energy Facilities on Wildlife and Wildlife Habitat* (Arnett et al. 2007).

Reconnaissance Site Visit, Meteorological Tower Construction, and Initial Biological Assessment

Once the landowner has granted permission to access the proposed wind energy site, the project proponent needs to arrange for a qualified wildlife biologist who is knowledgeable about the biology of bats and birds in the region to conduct a reconnaissance survey. The purpose is to obtain information on the vegetative communities and significant topographic features which will help determine the wildlife community using the project site. The biologist should prepare for the survey by securing recent aerial photography of the site (e.g. Google Earth imagery). In addition, the biologist should consult topographic maps to assess landscape level habitat features such as water or riparian features and/or significant geological features which may indicate high potential use of the area by wildlife. Surveys should be of sufficient duration and intensity to adequately address all habitat types in, and immediately adjacent to, the project area and provide a basis for predictions about species occurrence at the site throughout the year.

One of the first steps in determining whether a site has a wind resource sufficient for a wind development is to collect data through the installation of meteorological towers (met towers). AGFD requests project proponents recognize that the period of wind resource data collection (i.e. when met towers are operating) coincides with the pre-construction data collection period. Depending on the project timeline, AGFD requests project proponents consider initiating pre-construction monitoring (See <u>Chapter 3</u>, <u>Pre-construction Survey Protocols</u>) during the meteorological data collection phase.

Met towers usually collect wind data for a period of at least 1-2 years prior to wind tower construction. Many of these towers are considered temporary; however, a number of towers become permanent throughout the life of a wind project. Met towers (whether temporary or permanent) and their associated infrastructure have the potential to cause avian and bat

mortalities resulting from mid-flight strikes with the tower guy wires. Studies have shown guywired towers can cause four times more bird mortality than towers without guy wires (Young et al., 2003. <u>http://www.west-inc.com/reports/fcr_final_mortality.pdf</u>). While bats can also strike guy wires, the occurrence is much less frequent. In addition, the visibility of met towers is important for the safety of aircraft pilots at low flight elevations. To reduce the potential for bat and bird collisions, and to provide guidance for keeping pilots and personnel safe, AGFD has developed these recommendations. These guidelines can also be found in <u>Appendix C</u>.

- AGFD requests all *permanent* met towers be unguyed, free standing structures. If possible, AGFD also requests temporary met towers be unguyed, free standing structures.
- If guy wires are present, AGFD recommends the applicant attach Bird Flight Diverters (BFDs) **at 10-meter intervals along the length of each guy wire** (Note: There are several manufacturers of BFDs: TYCO, Preformed Line Products, Dulmison, etc.). Research shows the attachment of BFDs can reduce bird collisions by as much as 86-89% (Pope et al., 2006. <u>http://www.chelanpud.org/documents/Burch Final Report V1.pdf</u>).
- AGFD recommends all temporary towers are only on site for the minimum amount of time needed to monitor the wind resource. If towers are on site for more than 1 year, AGFD recommends carcass searches be implemented, especially during the bird migration period (see <u>Chapter 5</u>, <u>Post-construction Monitoring and Reporting</u>).
- If a temporary tower is going to become a permanent structure for the life of the project, AGFD recommends the tower(s) be included as part of the longer term (pre-construction and post-construction) monitoring program.
- AGFD recommends the applicant place acoustic monitoring stations on met towers in the proposed project area (Note: This will help collect bat activity information needed for pre-construction analysis). An acoustic monitoring station is defined as two AnaBat detectors, one at "ground level" (approximately 1.5 meters above ground) and the other with an elevated microphone, ideally within the future rotor swept zone, but not less than 30 meters high. Reynolds (2006) and Lausen (2006) provide detailed guidelines for detector deployment and operation. Rainey et al. (2006) provides an in depth discussion of acoustic monitoring systems. Acoustic monitoring should be intensified during bat migration periods (August 16 October 31). Acoustic data collection objectives should strive to collect as much acoustic information as is feasible across seasons with an emphasis on migration periods.
- Work with AGFD to determine the number of acoustic monitoring stations needed to adequately cover the project area. The number of acoustic stations will depend on project footprint and habitat complexity.
- When siting met towers, avoid habitat features that congregate wildlife such as water resources, habitat edges, etc.

AGFD Personnel Safety

• Low-level aerial flights can occur outside routine wildlife survey routes. GPS locations of all towers need to be provided to AGFD prior to construction to allow survey aircraft to avoid the towers. In addition, AGFD requests project proponents notify the Department when met towers are removed.

• For all monopole towers ≥ 50 feet tall, paint the top 30 feet of the tower in alternate orange and white paint. This does not apply to lattice towers or lit towers, both of which are more visible than monopoles.

Data Resources for Biological Information

AGFD Natural Heritage Program, Heritage Data Management System (HDMS) is an efficient and cost-effective source of biological information. HDMS is part of a global network of more than 80 Natural Heritage Programs and Conservation Data Centers. It identifies elements of concern in Arizona and consolidates information about their status and distribution throughout the state. Species lists are available by common name, scientific name, taxon, and county, and can be found at: <u>http://www.azgfd.gov/w_c/edits/hdms_species_lists.shtml</u>. Species abstracts are also available on the web at: <u>http://www.azgfd.gov/w_c/edits/hdms_abstracts.shtml</u>.

Another useful source of information is the Arizona Online Environmental Review Tool (http://www.azgfd.gov/hgis/). The Online Tool uses HDMS data to provide species lists based on the project area to gather initial biological data. However, obtaining a species list does not constitute a review of the project by AGFD. In addition, HDMS data does not include potential distribution of special status species. Be aware that occurrences are only recorded in HDMS if the site has been previously surveyed during the appropriate season, detection was made, and the observation was reported and entered into the database. As such, do not use the absence from the HDMS of an occurrence in a specific area to infer absence of special status species. It is also important to evaluate known occurrences of sensitive species and habitats near the site and in comparable adjacent areas.

In addition, AGFD has completed a State Wildlife Action Plan (formerly called the Comprehensive Wildlife Conservation Strategy) which should be used by wind developers to identify species and threats within their habitats. The State Wildlife Action Plan includes a list of Species of Greatest Conservation Need in Arizona by habitat type, outlines threats to species and habitats, and recommends actions which could be taken to address those effects.

Federal and State Agencies as Resources

Early consultation with both AGFD and USFWS will assist project proponents in determining the applicability of other state and federal laws, including the ESA, BGEPA, MBTA, and Arizona State Statutes and Arizona Game and Fish Commission Rules dealing with bat, bird, and raptor protection. Appendix A provides contact information for the six AGFD regional offices and headquarters. The USFWS has developed lists of federally Threatened, Endangered, and Candidate species arranged by county are available from the Ecological Services Offices at http://www.fws.gov/southwest/es/Arizona/Threatened.htm - CountyList. Information on birds which are high priorities for conservation action, and other general migratory bird information can be found at http://www.fws.gov/migratorybirds/. USFWS biologists can also offer information about listed species and designated critical habitat (see Appendix B for contact information). Early coordination with USFWS biologists will help identify potential impacts to federally listed and migratory species that are high priorities for conservation. The USFWS Arizona Ecological Services Field Office website is also a good source for guidance on the ESA,

species documents, county lists of Threatened and Endangered Species and Critical Habitat information (<u>http://www.fws.gov/southwest/es/Arizona/</u>).

Local Experts and Other Resources

Other helpful sources of information include contacts with biologists familiar with the area, including staff from universities, colleges, bird observatories, and Audubon chapters (http://www.audubon.org/states/index.php?state=AZ), as well as local bat experts and birders. National Audubon Society Christmas bird count data (http://www.audubon.org/bird/cbc) and North America Breeding Bird Survey data (http://www.mbr-pwrc.usgs.gov/bbs/) can provide useful information about species and abundance of birds during winter and spring in portions of Arizona. Audubon Arizona has mapped 30 officially identified areas in the state that they consider "Important Bird Areas" (http://www.aziba.org/). Additional information on raptor migration can be found at Hawk Watch International (http://www.hawkwatch.org/home/). Cities and counties may also have useful information on local bat and bird populations.

Framework for Determining Bat and Bird Study Effort (Categories)

With information from the preliminary site assessment, proposed project sites can be grouped into one of four categories to provide a general framework to assist in determining the duration and intensity of study needed for pre-construction and operations monitoring. Assigning projects to categories may not always be a clear-cut process, and projects may shift from one category to another as information from the pre-construction studies either reveals unanticipated issues or resolves expected concerns about potential impacts. Thus, AGFD recommends project proponents assess their project's category before, or at the time of, met tower construction. **Due to a paucity of data on effects of wind projects on wildlife resources, AGFD anticipates most proposed projects will be considered Category 3 or 4.**

For all categories of projects, recommendations to conduct more or less than one year of pre-construction surveys should be accompanied by a well-supported rationale and justification for the recommendation. The burden of proof rests with the party advocating the deviation from the standardized pre-construction survey effort. Caution is warranted in concluding a project will have low impacts to bats or birds based on preliminary site screening data because currently little is known about the range and distribution of Arizona bat populations, their migratory routes, and population variation from year to year. Additionally regional raptor migration pathways are poorly understood and annual populations can vary with changes in climate and fluctuating prey bases (e.g. prairie dog colonies, rabbits). Consider the following questions when assessing the project category:

- 1. Which species of bats and birds use the project area and how do their numbers vary throughout the year?
- 2. Are any of the following known, or likely to occur, on or near the proposed project site? (Note: "Near" refers to a distance within the area used by an animal in the course of its normal movements and activities.)

- a. Species listed as federal "Threatened" or "Endangered" (or candidates for such listing)?
- b. Special status bat or bird species?
- c. Bald or Golden eagles?
- 3. Is the site near a raptor nest, or are large numbers of raptors known or likely to occur at or near the site during portions of the year?
- 4. Is the site on or near important staging or wintering bird areas?
- Are there prey species such as prairie dog colonies and high insect prey bases attracting wildlife populations to the area?
 (Note: Species that may not appear to have a direct conflict with wind development may result in greater impacts to raptors due to the area's importance as a foraging site.)
- 6. Is the site likely to be used by birds whose behaviors include flight displays (e.g. common nighthawks, horned larks) or by species whose foraging tactics put them at risk of collision (e.g. contour hunting by golden eagles)?
- 7. Is the site near a known or potential bat roost, recognizing some species of bats will fly over 20 miles each way to forage?
- 8. Are there physical features such as ridgelines, cliff faces, caves (or cracks and fissures), unique vegetation communities, riparian areas, water or forage sources attracting and concentrating wildlife populations (e.g. foraging, roosting, breeding, or cover habitat)? Is the site near a known or likely migrant stopover site?
- 9. Is the site regularly characterized by seasonal weather conditions such as dense fog or low cloud cover which may increase collision risks to bats and birds, and do these events occur at times when birds may be concentrated?
- 10. If the site has characteristics which concentrate wildlife, what potential design and mitigation measures could reduce impacts?

Category 1 – Project Sites with Available Wildlife Data suggesting No Significant Impacts to Wildlife

Most Category 1 projects will require one year of data collection. For those Category 1 projects which have at least one year of information regarding the use of a site by resident and migratory species, as well as credible mortality data, reduced pre-construction study effort may be appropriate. Category 1 may be appropriate for projects surrounded by or near existing wind energy projects which have been studied sufficiently and/or for which there is little uncertainty as to the level of impact. Factors to consider in determining whether or not data from an adjacent facility would allow a project to be considered for Category 1 include:

- Whether the field data were collected using a credible sample design.
- Where the data were collected in relation to the proposed site.

- Whether the existing data reflect comparable turbine type, layout, habitat, suitability for migratory species, physical features, and winds.
- Whether the data are scientifically defensible and still relevant.

Consultation with USFWS, AGFD, biologists with specific expertise, and other appropriate stakeholders (i.e. a conservation organization representative) is recommended when considering whether a project qualifies as Category 1. Caution is warranted in extrapolating existing data to unstudied nearby sites. Slight topographical or habitat variations can make substantial differences in bat and bird site use and potential impacts. In addition, technological changes including use of large turbines, variations in turbine design or layout, increased operating times, and use of different lighting may require new or additional data gathering. Pre-construction studies for Category 1 projects should focus on information gaps and particular species of concern, if any; and the cumulative impact analysis should address the effects of the proposed project combined with surrounding sites. These studies should build upon and expand existing data about those species from nearby wind resource areas.

Category 2 – Project Sites with Little Existing Information and No Indicators of High Wildlife Impacts

If the preliminary site assessment for a project area indicates there are no potential issues (i.e. known occurrence of special status species, knowledge of significant raptor or bat migration through the project area, or high levels of fatalities at nearby wind projects) and no substantial body of information from nearby projects indicates high potential for wildlife impacts, the project area is likely to be categorized as Category 2. Pre-construction surveys should be conducted a minimum of one year. This will allow for an assessment of how bats and birds use the site during spring, summer, fall, and winter, and may require additional years of survey if data from the first year is inconclusive.

Category 3 – Project Sites with High or Uncertain Potential for Wildlife Impacts

Project sites with high levels of bat and/or bird use or risk, presence of special status species, or considerable uncertainty regarding potential wildlife impacts will need a minimum of two years of study to help understand and formulate ways to reduce impacts. Characteristics which may put a proposed project site in Category 3 include: high prey abundance such as rodents or prairie dog colonies (current or historic) within, or immediately adjacent to, project areas that could attract resident and migratory raptors; known avian migration stopovers such as water bodies within or immediately adjacent to the project; high insect abundance that may increase potential as a bat foraging area; special status species occurring on or adjacent to a proposed site; or high concentrations of migrating, wintering, and/or breeding raptors. Projects for which little information is available on bat and bird use potential risk are also included in Category 3.

For most Category 3 projects, two years of data collection are recommended because one year will not adequately characterize bat and bird use due to high variability in seasonal populations from year to year. Additionally, in areas of seasonal importance (e.g. known or expected bat and raptor migration areas) the standard timing and frequency of surveys (e.g. weekly) may be inadequate to characterize overall use during these critical periods.

The number and size of turbines and the extent of the area covered by the project may also influence the need for more or less study because of a direct relationship between the number of turbines and the magnitude of the potential impact to bat and bird populations. Development of numerous projects over large geographical areas, or those covering a heterogeneous mix of habitats and terrain, may need additional specialized or multi-year studies if these areas have never been surveyed. Such large-scale studies may be best addressed with a collaborative research approach encompassing a number of different projects within a region.

Category 4 – Project Sites with Significant Impacts to Wildlife

Wind development proposed within designated wilderness areas, national parks or monuments, state parks, regional parks, and wildlife or nature preserves should be considered Category 4. Some projects for which preliminary information gathering or existing data indicates potential for unacceptable risk of bat or bird fatalities may also be appropriately classified as Category 4, particularly if no feasible avoidance or mitigation measures are available to reduce impacts. In Arizona, Category 4 areas include riparian corridors and areas of significant topographic relief. AGFD will not support Category 4 wind energy projects unless a minimum of three years of data indicate the suspected impacts to wildlife populations are not significant.

If a Category 4 project moves forward despite indications that high levels of bat or bird fatalities may occur, and operations avoidance and minimization options to reduce the impacts are limited, then the project may require costly, ongoing re-assessment of impacts and adjustment of mitigation including potential operational shutdown. The most critical component and progressive need in wind development planning today, and one which best addresses cumulative impacts, is the avoidance of areas where unacceptable risk to wildlife occurs. For those areas, mitigation is no substitute for poor site placement (e.g. Altamont Pass, CA).

Reporting

Report #1: Preliminary Site Screening

This report should include data from the initial reconnaissance visit as described in this Chapter. Include information on the assessment of the potential for bats and birds to occur at the site and a preliminary evaluation of collision risk. This report should contain sufficient data to conclude with a data-driven framework the Category to which the potential project may be designated. Submit the report to AGFD for concurrence. This should be completed prior to the development and submittal of the pre-permitting study plan.

Information in this report should include but not be limited to:

- A description of the vegetation community and major topographical features.
- Information gathered from state and federal agencies on wildlife populations in the area including any Threatened and Endangered species, raptors, and significant bat populations (especially known migration and/or colonies).
- Any information on known or suspected migratory corridors for bats and birds.
- Analysis of potential impact and mitigation to avoid impacts to wildlife (possible direct, indirect, and cumulative effects).

Where to Submit Bat and Bird Data and Reports

AGFD encourage data owners to share raw data and reports by submitting results to the PEP. Please e-mail a complete dataset with metadata and reports to pep@azgfd.gov or mail on a CD to the following address:

Arizona Game and Fish Department -WMHB Project Evaluation Program 5000 W. Carefree Highway Phoenix, AZ 85086

Please specify any viewing restrictions or applications required and any information which may be considered proprietary or confidential. AGFD requests the following necessary elements of data submittals: 1) electronic format, 2) geographic locations of biological observations including projected or geographic coordinate system and datum, 3) attributes defining observational data, 4) metadata and 5) monitoring reports (preferably in PDF format).

CHAPTER 3: PRE-CONSTRUCTION SURVEY PROTOCOLS

This chapter provides guidance to developers on collecting biological information to assess the potential direct and indirect impacts to bats and birds at proposed wind energy sites. It also describes the study methods available for bat and bird field studies and recommended protocols for using the methods. These methods are a synthesis of other state and federal agency recommendations, wildlife literature, and recommendations based on local data from Arizona habitats and wildlife populations. While the techniques for quantifying effects to wildlife may by standardized, certain techniques may work better at some sites than others. Therefore, it is recommended each site develop a site-specific pre-construction study plan developed in coordination with AGFD and USFWS. Several good examples which can be used for assisting in developing a study plan can be found at West, Inc website, <u>http://www.westinc.com/reports/</u>. In the spirit of adaptive management, it is expected these *Guidelines* will undergo revisions and adjusted to remain current with the best available and accepted science that is pertinent to an individual site and/or region.

Developing a Pre-construction Study Plan

An important component in the development of a pre-construction study plan is early consultation with AGFD, USFWS, the Federal land management agency (if applicable), and other stakeholders with an expressed interest in the project. Project proponents and/or permitting agencies should consult with AGFD to evaluate pre-construction study designs, assess impacts, and establish permit conditions for operations monitoring protocol and mitigation. Many scientific questions generated by a wind energy project proposal can be addressed with input from this collaboration.

Developing a detailed pre-construction study plan involves asking questions about the potential for bats and birds to occur at the site, how bats and birds may use the site, and whether they may be at risk of colliding with wind turbines. Development begins with a clear identification of the impact questions which must be addressed, and then establishing a study design appropriate for answering those questions. The pre-construction study will provide the basis for an impact assessment and subsequent recommendations for micro-siting or other impact avoidance, minimization, or mitigation measures. Project proponents should base the duration and focus of pre-construction studies on the availability of site-specific baseline wildlife and habitat data needed to answer impact questions, the species potentially affected, and the magnitude of the anticipated effect. The questions used to determine the project's category (Chapter 2, Preliminary Site Screening) will aid in the development of the pre-construction study plan.

In addition, the National Wind Coordination Committee (NWCC) provides detailed information about the metrics and methods for designing pre-construction studies for diurnal birds (Anderson et al., 1999). Smallwood (2007) provides important information on quantifying bird mortality from wind turbines. Kunz et al. (2007) developed guidelines to address nocturnally active bat and bird species in relation to wind energy development. AGFD recommends the project proponent consult each of these documents in the course of developing pre-construction and operations study design. While the above mentioned documents are current at the time these *Guidelines* are being written (2009), wind energy and the science evaluating wildlife impacts related to wind energy projects demand current literature searches be conducted.

Nocturnal Bat Survey Methods

Avian collisions with wind turbines have been a source of concern for almost two decades, but only recently have researchers turned their attention towards the impacts to bats. Compared to birds, much less is known about the life histories, habitat requirements, behavior, and geographic ranges of Arizona's 28 bat species, making an assessment of wind project impacts to bats a difficult subject to address in pre-construction studies. Bats are long-lived mammals with few predators and low reproductive rates (Kunz, 1982). Therefore, sustained, high fatality rates from collisions with wind turbines could have significant impacts to bat populations (Racey and Entwistle, 2000). Current and historic population figures for most species of bats remains elusive, but many populations are believed to be in sizeable decline (Arnett et al., 2007). Due to the levels of bat fatalities at some wind projects, and as population estimates for many species remain unknown, cumulative impacts must be considered for bat species (Kunz et al., 2007).

Bat mortality at wind developments in the U.S. was first reported in Minnesota (Johnson et al. 2003, Osborn et al. 1996), and fatalities have been documented at wind developments in at least 10 other states (Johnson 2004 and 2005). Of these fatalities, most have been migratory tree bats (i.e. hoary, red and silver-haired bats). In Arizona, the species at greatest risk of being impacted by wind development include: hoary bats (Lasiurus cinereus), silver-haired bats (Lasionycteris noctivagans), western red bats (Lasiurus blossevillii), Mexican free-tailed bats (Tadarida brasiliensis), and lesser long-nosed bats (Leptonycteris yerbabuenae). Other species which likely migrate, but whose migratory patterns are poorly understood in Arizona include: Western mastiff bats (Eumops perotis), pocketed free-tailed bats (Nyctinomops femorosaccus), and big free-tailed bats (Nyctinomops macrotis). Arizona has a different bat species assemblage than the Northeast where the most extensive bat fatality studies have been conducted. While north-south bat migration has been at least locally documented for several species, pathways of migration are poorly known. Given the diversity and complexity of bat movements within the state, and the uncertainty surrounding potential impacts of wind turbines on bat populations, pre-construction studies are necessary at all proposed wind energy sites to investigate the presence of migratory or resident bats and to assess collision risk. The primary methods used to assess bat activity/behavior and potential threats are provided below. For additional information, project proponents should consult Assessing Impacts of Wind-Energy Development on Nocturnally Active Birds and Bats: A Guidance Document to design project and site-specific assessments (Kunz et al., 2007).

Some of the methods provided below are not recommended for every project, but may be needed to answer particular questions about size, species composition, behavior, and activity patterns of roosts, or to further investigate habitat features which may attract bats. Table 1 summarizes each survey method and describes appropriate usage. Biologists with training in bat identification, equipment use, and data analysis and interpretation should design and conduct all studies

discussed below. Mist-netting and other activities involving capturing and handling bats require a special license (Scientific Collecting Permit) from AGFD (R12-4-418). The objectives of bat surveys during the pre-construction phase should be designed to determine: 1) species occurrence and diversity; 2) activity levels including relative abundance and daily/seasonal timing; and 3) potential migration corridors.

Acoustic Detection for Bats

Acoustic detection involves the use of specialized acoustic equipment (i.e. AnaBat, Pettersson, ABAT) which allow an experienced user to identify bat species by comparing recorded calls to a reference library of known calls. The objective of acoustic surveys is to determine relative abundance, activity patterns, and species or species group identification. Broadband detection systems covering the frequency range that bats use can provide an index of activity from echolocation calls. Acoustic monitoring provides information about bat presence and activity, as well as seasonal changes in species composition, but does not measure the number of individual bats or population density. Acoustic monitoring only records detections, or bat passes, defined as a sequence of two or more echolocation calls, with each sequence or pass, separated by one second or more (Hayes, 1993). Furthermore, there is some question about how much bats use echolocation while migrating as opposed to during foraging or while navigating among obstacles; so caution is necessary when assessing bat use of an area based only on acoustic monitoring data. Passive acoustic surveys can provide useful pre-construction information by establishing baseline patterns of seasonal bat activity at proposed wind energy sites. Researchers should be aware that with the current state of knowledge about bat-wind turbine interactions, a fundamental gap exists regarding links between pre-construction assessments and operations fatalities. There is evidence that bats might be attracted to newly created wind developments and their associated nacelles and blades (Kunz et al, 2007).

Project proponents should conduct acoustic monitoring for bats at all proposed wind energy sites unless defensible, site-specific data are available indicating that the project is unlikely to pose a risk to bats. Monitoring for a full year is recommended because little is known about the timing of bat migratory activity in many parts of the state, and some bat species overwinter in Arizona and can be active throughout the year. Year-round surveys are particularly important at proposed project sites if the sites are likely to support resident bat populations and include habitat features conducive to general bat activity (e.g. nearby roosts, water bodies). If year-round surveys are not feasible, acoustic monitoring should include at least spring and fall migration, the periods that pose the greatest risk to bats. Data on environmental variables such as temperature, precipitation, and wind speed should be collected concurrent with the acoustic monitoring so these weather data can be correlated with bat activity levels. Project proponents should consult bat experts, AGFD, and USFWS to make a determination as to the credibility and applicability of any existing data and when surveys should be conducted. In general, the objective of the acoustic survey is to augment the mist net surveys by detecting species which have not been captured, help to determine relative abundance of bats in the area, and collect data on migratory activity. Acoustic stations should be distributed evenly over the project site to maximize the ability to collect data, but in sites with varied topography, they should also be placed to sample varied habitats.

Mortality generally occurs in the rotor-swept area, therefore, AnaBat microphones should be placed as high above the ground as possible, at least 30m. Existing met towers or temporary towers can be used to allow AnaBat detector microphones to be hoisted high above the ground. All AnaBats at a site need to be at a consistent height so that data are comparable. Place two acoustic detectors at each met tower in the proposed project area, one at "ground level" and one elevated. Place the ground level detector approximately 5 feet (1.5 meters) above the ground to avoid acoustic interference from low-lying vegetation. Place the elevated detectors as high as possible on met towers without interfering with weather monitoring equipment, ideally at the future rotor-swept zone, but not less than 30m. Reynolds (2006) and Lausen (2006) provide detailed guidelines for detector deployment and operation. Rainey et al. (2006) provides an in-depth discussion of acoustic monitoring systems.

Some acoustic monitoring systems are designed to run unattended for long periods of time using solar power and collect data passively by storing bat calls for later analysis. Once the detectors have been established on towers, monitor nightly. Analysis of the data, however, can be conducted on a subset of the recordings by making a preliminary screening of the data to look for spikes of activity, with the remainder stored for later analysis if warranted. Project proponents should make decisions on the level of effort needed for screening and analyzing the pre-construction acoustic data in consultation with a bat biologist experienced in acoustic analysis.

Bat studies and research beyond those recommended in the *Guidelines* are needed to: 1) assess species composition and relative abundance of bats at proposed wind energy sites, 2) assess migration routes and the timing of migration, and to 3) help researchers understand temporal and spatial patterns of bat activity at facilities that encompass diverse landscapes (Kunz et al., 2007). The NWCC Wildlife Workgroup's publication, *Wind and Wildlife Key Research Topics* (May 2008, http://www.nationalwind.org/pdf/NWCC_ResearchPriorities.pdf) provides an overview of current issues and research needs. AGFD may request to include contributions toward this research as mitigation for proposed wind energy projects. These contributions would be in addition to the pre-construction monitoring recommended here. Wind developers are urged to participate in research to develop better bat risk assessment methodologies by making their project sites available to researchers, by collaborative funding of research efforts, and by releasing study results.

Mist-Netting for Bats

Mist-netting is the most common survey method for capturing bats. However, bat biologists and experts generally do not consider mist-netting for bats to be an effective method for assessing potential risk to bats at a proposed wind energy site (Kunz et al., 2007). Since many bats fly above mist-net heights, surveying from the ground is not the best way to determine a wind energy project's potential impact to bats. In addition, not all wind energy sites offer conditions that are conducive to netting. Most mortalities occur when turbine blades strike bats flying at heights greater than 20m. Therefore, mist-netting alone is inappropriate for assessing bat activity at proposed wind energy installations and should be considered a low priority method for establishing the type of baseline data needed for pre-construction surveys (Lausen et al. 2006). With these limitations in mind, mist-netting does have a role among survey methods because this

technique helps to establish a species list for an area, including species that are difficult to identify or detect acoustically as well as age, sex, and reproductive status of local bat populations. Mist-netting must be conducted on no- or low-wind nights without precipitation because bats detect and avoid moving nets. Dark nights, closest to new moon, are best. Mist-netting should be conducted on multiple nights, July through October to account for natural fluctuations in activity. A survey is defined as a single night mist netting at a site. Surveyors should attempt to sample within different habitats at the site with the goal to maximize species captures. Surveys should begin at sunset and continue for a minimum of 3 hours, or until an hour after the last bat was captured, whichever is longer. A variety of factors influence capture success on any given night, so it is important to recognize mist net surveys may only provide a partial list of species in the area, and augment acoustic surveys.

Mist-netting and acoustic monitoring are complementary techniques that, when used together, can provide an effective means of inventorying the species of bats present at a site (O'Farrell et al. 1999). If mist-netting is to be used to augment acoustic monitoring data at a project site, trapping efforts should concentrate on potential commuting, foraging, drinking, and roosting sites. Methods for assessing colony size, demographics, and population status of bats can be found in O'Shea and Bogan (2003). Kunz et al. (1996) provide detailed guidelines on capture techniques for bats, including mist-nets and harp traps.

Roost Surveys for Bats

Pre-construction survey efforts should include an assessment to determine whether nearby mines, caves, bridges, buildings, or other potential bat roosts occur near proposed wind turbine sites. If active roosts are detected during this assessment, exit counts and roost searches can provide additional information about the size, species composition, and activity patterns for any bat-occupied features near project areas.

Exit counts require a skilled observer, equipped with a bat detector and call storage system, as well as night vision equipment and supplemental infrared illumination, watching a bat roost exit at dusk when bats are leaving for their nightly foraging. Recording and later viewing of the exodus with one or more properly placed infrared video cameras (with supplemental infrared illumination) can allow a single biologist to cover large structures or abandoned mines with several portals. Rainey (1995) provides a guide to options for exit counts. Many bat species are long-distance fliers and can forage in areas 50 miles or more from known roost and maternal sites. Therefore, it is important to assess significant regional roost sites (e.g. Grand Canyon) and their relationships via foraging and movement patterns within a proposed wind development site.

Roost searches can document bat species that are difficult to detect acoustically or with mist-net capture. Roost searches are conducted by looking into or entering potential bat roosts (usually using artificial illumination) with the intent of finding roosting bats or bat "sign," including guano, culled insect parts, and urine staining. Conduct roost searches cautiously because roosting bats are sensitive to human disturbance (Kunz et al., 1996). Never conduct a roost search at known maternity roosts. Searches of abandoned mines or caves can be dangerous and should only be conducted by experienced researchers. For mine survey protocol and guidelines for protection of bat roosts, see the appendices in Pierson et al. (1999).

Visual Monitoring of Bats

The tools and survey techniques available to help understand how, when, where and why bats collide with wind turbines each have their own strengths, limitations, and biases, making it critical to use a combination of survey methods to assess activity levels in a given area. Use of nocturnal visual survey equipment can aid researchers in determining bat activity level at a site. In general, the equipment used for recording or observing nocturnal activity include night-vision equipment, thermal infrared equipment, and Radio Detection and Ranging (Radar). Kunz (2004) and Kunz et al. (2007) provide detailed discussions of available and emerging technology for observing nocturnal behavior of bats and analyze the uses, advantages, and disadvantages of each.

Night-vision goggles, scopes, and cameras make it possible to follow and identify night flying bats and birds. Improvements in technology have increased the ability of researchers to detect and identify animals. Night-vision equipment is most useful for assessing general activity patterns, flight direction and altitude, and behavior.

Thermal infrared imaging cameras are designed to detect heat emitted from objects in a field of view without the need for artificial illumination (Kunz et al. 2007). Thermal imaging can be used to obtain information on the temporal aspects of bat or bird migration in addition to quantification of avian movements. The variability in the quantity of migration over a project area coupled with the occurrence of weather conditions that cause migrants to fly at low altitudes can be used to estimate the number of occasions per season when collision events could theoretically occur. Thermal imaging results are best compared with other methods like acoustic detection and radar.

Radio Detection and Ranging (Radar) surveys are useful for investigating nocturnal migrants passing through a proposed project area. Common types of Radar used to study bats and birds include large weather radars (e.g. NEXRAD), tracking radar systems, and marine radar. NEXRAD Doppler radars are weather surveillance tools that can determine general migratory pathways, migratory stopover habitat, roost sites, nightly dispersal patterns, and the effects of weather on migration (Gauthreaux and Belser, 2003; Kunz, 2004). NEXRAD is not useful, however, for characterizing high resolution passage rates or altitude data over small spatial scales. Tracking radar systems can provide information on flight paths of individual insects, bats, and birds; however, it does not provide a broad view of migration over a given site and is not widely available. Horizontally mounted marine navigation radar allows accurate mapping of the trajectories of bats or birds, while vertically mounted scanning radar provides information on flight altitude. Mobile, low-power, high resolution marine surveillance radar has been used since 1979 to monitor collision risks of birds near power lines (Gauthreaux, 1985). Marine radar's advantage over Doppler and tracking radars is they are relatively inexpensive, available, dependable, easy to operate, and portable (Kunz et al. 2007). Radar surveys cannot identify bat or birds to the species level or reliably distinguish bats from birds, but can help identify use of a site by nocturnal migrants, making it suitable as an additional tool for site assessment.

Technique	Purpose	When to Use	Seasons	No. Years Recommended
Acoustic Detection	Acoustic monitoring provides information about bat presence and activity, as well as seasonal changes in species composition, but does not measure the number of individual bats or population density.	Conduct acoustic monitoring for bats at all proposed wind energy sites.	Surveys should be intensified during migration (August 16 – October 31); Year-round surveys will yield additional information.	Cat. 1: 1 year min Cat. 2: 1-2 years Cat. 3: 2 year min Cat. 4: 3 years
Mist-Netting	This capture technique can help to distinguish species that are difficult to identify or detect acoustically and to gather additional information such as species, age, sex, and reproductive status of local bat populations that no other source, short of collecting the bat, can provide. Such information may be relevant in pre-construction studies if the goal is to evaluate potential project impacts to a local bat population.	Use with acoustic monitoring to provide an inventory of the species of bats present at a site (O'Farrell et al., 1999).	In general, April – October. See mist-netting section above for survey details.	Cat. 1: 3 survey min Cat. 2: 5 surveys min Cat. 3: 7 surveys annual Cat. 4: 9 surveys annual
Roost Surveys	Include an assessment to determine whether known or likely bat roosts in mines, caves, bridges, buildings, or other potential roost sites could occur near proposed wind turbine sites. If active roosts are detected during this assessment, exit counts and roost searches can provide additional information about the size, species composition, and activity patterns for any bat-occupied features near project areas.	Use where potential roost sites occur near proposed wind turbine sites.	Internal Roost Survey: anytime, use caution if the roost could be a hibernaculum or maternity colony; External Roost Survey: Conduct a minimum of 1 survey each season – recognize that absence of activity does not indicate absence of bats	For each category: surveys should be conducted until such time that the roost use can be described
Visual Monitoring	Night-vision , thermal infrared imaging , and radar can be used to augment the information from above survey methods.	Use when data from above survey methods are insufficient.	Should be conducted in conjunction with other surveys within a similar time frame	Should be conducted in conjunction with other surveys within a similar time frame

Table 1. Nocturnal Bat Survey Techniques for Pre-Construction Studies

Diurnal Bird Survey Methods

Descriptions of avian survey techniques are provided below. Table 2 summarizes each and describes appropriate usage. All of the survey techniques require experienced surveyors who are skilled at identifying the birds that are likely to occur in the project area and who are proficient at accurately estimating vertical and horizontal distances. Kepler and Scott (1981) provide details on training observers to estimate distances and testing surveyors for their abilities to identify birds by sight and sound. Analysis of data from surveys should include suitable measures of precision of count data such as standard error, coefficient of variation, or confidence interval (Rosenstock et al., 2002).

Large Bird Use Counts

The large bird use count (LBUC) is a modified point count that involves an observer recording bird detections from a single vantage point for a specified time period. This survey technique provides information on bird species composition, relative abundance, and bird behavior that may enhance vulnerability to collisions with wind turbines. Bird use counts are especially useful to provide quantitative data on larger birds like raptors, ravens, waterfowl, and other waterbirds, but can provide limited information on smaller bird activity.

Project proponents should select LBUC sample sites at vantage points that offer unobstructed views of the surrounding terrain and corresponding airspace. The number of selected observation points depends on: 1) the number and spacing of potential turbines or turbine strings, 2) the ability to observe several potential turbine locations from a single point (Morrison, 1998), 3) whether larger or smaller birds are the study focus, and 4) the heterogeneity of terrain and habitats. Establishing sufficient sample points to achieve an average minimum density of 1 to 1.5 sample points every one square mile (2.6 square kilometers) is normally adequate for large birds. Mark the observation points in the field with a labeled stake and geo-reference using global positioning system (GPS).

On large projects, a randomized sampling method, such as a systematic sample with a random start, is one way to help reduce bias and achieve independence of sample points. For example, if the proposed project consists of nine or fewer turbines, sample each turbine site; however, if the proposed project includes many turbines (e.g. 50 or more), a systematic sample selecting every third turbine may be used. The goal is to create enough sample points to meet analytical and statistical variance objectives and to completely cover the area occupied by the proposed turbine locations. On sites that support multiple habitat types, systematically stratify sampling among the habitats to ensure sufficient analysis of habitat variability. Particular emphasis should be given to unique habitat features that are known to attract a higher diversity of species and greater abundance of individuals. Categorize habitat according to the descriptions in ReGAP, <u>http://fws-nmcfwru.nmsu.edu/swregap/pubs</u>, and Arizona Partners in Flight Bird Conservation Plan, <u>http://www.azgfd.gov/pdfs/w_c/partners_flight/APIF%20Conservation%20Plan.1999.Final.pdf</u>.

Conduct LBUCs at each point location for 30 minutes once every week during spring migration, summer breeding, and fall migration. Sequence observation times to cover most daylight hours (for example, alternate each week with morning and afternoon surveys) and different weather conditions, such as windy days. Monitoring data collected at each LBUC point should include:

- Time
- Species
- Number
- Estimated distance from the observer to each bird
- Activity
- Habitat
- Flight direction
- Flight height estimated to the nearest meter

Weather and environmental data to record at each visit include:

- Temperature
- Wind speed and direction
- Visibility
- Barometric pressure
- Cloud cover
- Precipitation

For consistency in comparing bird use, report the results of bird use surveys as number of birds per a specified time period. The bird use per 30-minute metric allows for comparison with other past studies. This metric can be used to discuss bird use at the project site and in the rotor-swept area out to some distance, time spent in the area of interest, and bird use at some height above ground. This information can be broken down to groups of birds or individual species if desired.

Raptor Nest Searches

AGFD recommends raptor nest searches be done at all proposed project sites to determine the number of nesting raptors that will be impacted. Raptor nest searches will provide baseline information to aid in micrositing decisions and disturbance buffers around raptor nesting territories. Surveys should be conducted during the breeding season within a radius of at least two miles of proposed turbine locations, and document the number of nesting pairs, activity status, and their location. Search distances can vary depending on the target raptor species and vegetation community. Consult with AGFD, USFWS, and the Federal land management agency (if applicable) to establish the list of target raptor species for nest surveys.

Nest surveys can be conducted from the ground or air. If the area to be covered is large and/or inaccessible due to difficult terrain or private property considerations, helicopters are a useful way to survey for nests. Coordinate with landowners/land managers to ensure helicopter use would be permitted. Helicopters are also a particularly efficient means of surveying for nests in open country such as grassland or desert. For both aerial and ground nest searches, researchers should avoid approaching the nest within 1000ft to minimize nest disturbance, particularly when surveying from helicopters during the breeding season (February to August). When conducting foot surveys during the breeding season caution is warranted as site fidelity is weakest during the courtship and egg laying period. Therefore, if active nests are found, limit disturbance by remaining in the area for the shortest time possible to record the data. AGFD should be notified prior to conducting nest surveys as ongoing surveys and research in several areas of the state

may be impacted by multiple surveyors. Also, contact AGFD, USFWS, and the Federal land management agency (if applicable) for species-specific protocols that may be available.

Migration Counts for Birds

Migration counts are recommended when there is evidence suggesting the site has potential for high rates of bird migration (e.g. within or near known migratory corridors, abundance of major prey (prairie dogs), or along prominent north-south topography and habitat features). Birds flying through or stopping over in the project site during migration are at risk of colliding with turbines. This may represent the greatest overall and cumulative threat to some taxa (e.g. raptors) in Arizona from wind energy development. Estimating risk to nocturnal migrants requires specialized techniques, which are discussed below, but daytime migration counts can help assess the number and flight height of diurnal birds flying through or over an area. Arizona is within the Pacific Flyway, one of four major north-south migratory corridors that cross the North American continent between Alaska and Central America. Every spring and fall millions of birds fly through this corridor on their way to and from their breeding and wintering grounds. Much of the state is in the Intermountain Flyway, a regional area of the Pacific Flyway delineated by Hoffman et al. (2002). The Intermountain flyway maintains one of the largest known concentrations of migrating raptors in the western U.S. and Canada (Smith and Neal, 2008). Annual totals range from 6,100 to 12,300 raptors of nineteen species.

Migration rates vary considerably from one day to the next, depending on weather conditions; therefore, conducting multiple surveys per week for the migration counts provides a more complete picture of risk to diurnal migrating birds than using only LBUCs. If the project site is within a likely migration route for raptors or other diurnal migratory birds, migration counts are a relatively simple technique to assess species composition and relative abundance and to estimate flight height of migrants. To conduct a migration count, establish vantage points (stations) along ridges or passes within the wind resource area that offer wide fields of view (360 degrees). Place surveyors throughout the wind resource area approximately every one mile along an east-west axis extending one mile beyond the wind project footprint. Start observations around 1000 hours for a six-hour period, two days per week, for six weeks between September 15 and October 31 to assess large bird migrations. This will ensure good coverage and allow results to be compared with existing data. Data recorded for each bird observation should include:

- Time
- Species
- Number
- Activity
- Habitat
- Flight direction
- Estimated flight height

Small Bird Use Counts

Small bird use counts (SBUCs) should be conducted when one or more small birds of special status or species of concern are thought to breed in, or adjacent to, the project area. SBUCs are essentially LBUCs conducted at a greater density of smaller-radii point count circles. SBUC

sampling sites can consist of LBUC sites but must apply a smaller radius, ranging from 160 to 330 feet (50 to 100 meters), depending on habitat type (Savard and Hooper 1995).

SBUC sampling points should be at least 820 feet (250 meters) apart to reduce the probability of double-counting individual birds (Ralph et al., 1995). If turbine locations are known, establish SBUC sites among turbines. If turbine locations are not known, but the general area where turbines will be placed is known, locate the SBUC sites in a grid pattern in the general area. The exact number of required sample sites depends on the size and extent of the project site, but sampling intensity should adequately estimate breeding small bird composition and abundance within the project area. Permanently mark the observation points in the field with a labeled stake and geo-referencing using GPS.

To determine which birds are breeding on the project site, conduct SBUCs three times at approximately two-week intervals during the appropriate time of year (April through July is the breeding season at higher elevations in Arizona, and February through May in lower [<2000 feet elevation] desert regions). Conduct surveys no earlier than a half-hour before and no later than four hours after sunrise. Time spent at each count station should be 10 minutes (Ralph et al., 1995). At each point, observers should record all birds detected by sight or sound during the survey period. Data recorded for each bird observation should include:

- Time
- Species
- Number
- Estimated distance from the observer to each bird
- Activity
- Habitat
- Flight direction
- Flight height estimated to the nearest meter

Area Searches for Birds

Area searches should be conducted only when secretive or difficult to detect special status or species of concern are thought to occur within or near the project area. For example, researchers may use an area search if they are concerned that a special status bird species may be present in the project area, but undetected by BUCs because the bird is secretive or the sampling sites do not include appropriate habitat. This would include riparian habitat which is infrequently represented in point counts since it constitutes a small, linear proportion of the project area. Standardize the area search by specifying the search duration and the size of the area being searched to quantify species numbers and abundance (Ralph et al., 1993; Watson, 2003). Standardized area searched should provide species richness data that can be compared between different project areas or for sites within a single large wind resource area.

Winter Bird Counts

Some species of birds concentrate in larger groups and flocks during the winter with the specific localities varying annually depending on the availability of vegetative cover, roosts, and/or food resources. Winter flocking species in Arizona include waterfowl, sandhill cranes (*Grus canadensis*), pinyon jays (*Gymnorhinus cyanocephalus*), common ravens (*Corvus corax*),

American crows (*Corvus brachyrhynchos*), horned larks (*Eremophila alpestris*), American robin (*Turdus migratorius*), bluebirds (*Sialia spp.*), sparrows (*Ammodramus spp.*), longspurs (*Calcarius spp.*), meadowlarks (*Sturnella spp.*) and blackbirds (*Xanthocephalus* and *Agelaius spp.*). In areas with pinyon pine and juniper stands, periodic bumper crops of pine nuts and juniper berries will entice wintering flocks of American robins, bluebirds, and pinyon jays to congregate in flocks numbering in the 1000s. Therefore, wind energy sites in this habitat periodically have the potential of taking a heavy toll on local foraging bird populations. Similarly, when prey densities are high and weather favorable, raptors also frequently congregate in exceptional number in areas during the winter, particularly in grasslands and agricultural areas.

Winter bird counts are recommended in grasslands, agricultural areas, pinyon pine/juniper habitats where they are within a ¹/₂ mile of an open body of water (e.g. earthen tanks, ring tanks, and springs) from mid-November through mid-March to assess the potential impact of wind energy installations. See Small Bird Use Counts for methodology, except conduct surveys every two weeks between sunrise and four hours after sunrise.

Nocturnal Migratory Birds

Although there are currently no accurate survey methods for detecting nocturnal migratory birds, it is important to be aware of the potential for significant wind energy impacts on bird species with this behavior. Most songbirds, waterfowl, shorebirds, herons, and egrets migrate at night (Kerlinger and Moore, 1989) and radar studies have yielded some insight into general patterns of night flying behavior. Nocturnal migrants generally take off soon after sunset, ascend to their cruising altitude between 300 and 2,000 feet (90 to 610 meters) and land before sunrise (Kerlinger, 1995). Current turbine designs place rotor-swept areas within the "cruising altitude" of these nocturnal migrants. In general, studies show that the paths of high elevation nocturnal migrants are less affected by topography or habitat, but some studies suggest that landforms can have a significant guiding effect for birds flying below 3,300 feet (1000 meters) (Williams et al., 2001). Low cloud cover or head winds can reduce the above ground level altitude of migrants, bringing more birds within range of turbine blades (Richardson, 2000).

Once nocturnal migrants descend from their flying altitude and select a site for cover, foraging, and resting, local landforms and habitat conditions may play a role in determining where they alight (Mabey, 2004). Biologists knowledgeable about nocturnal bird migration and familiar with patterns of migratory stopovers in the region should assess the potential risks to nocturnal migrants at a proposed wind energy project site. Features that may strongly concentrate nocturnal migratory birds into an area, and thus should be avoided when selecting potential wind energy sites, include riparian areas (including heavily wooded washes in otherwise sparsely vegetated landscapes), open water bodies, and isolated homesteads with shade trees or agricultural windbreaks.

Table 2. Diurnal Bird Survey Techniques for Pre-construction Studies

Technique	Purpose	When to Use	Seasons	No. Years Recommended
Large Bird Use Counts	To provide baseline data on bird species composition, occurrence, frequency, and behavior to compare with operations use and fatality data; to inform micrositing decisions; to provide estimate of potential collision risk based on time spent in rotor-swept area; to provide an estimate of spatial and temporal use of site by all diurnal birds, but primarily large birds (raptors, vultures, corvids, and waterfowl).	Use on all proposed wind energy projects.	April – July	Cat. 1: 1 year min Cat. 2: 1-2 years Cat. 3: 2 year min Cat. 4: 3 years
Raptor Nest Searches	To provide baseline data on location and activity level of nesting raptors in relation to proposed wind turbine sites, microsite turbines to reduce potential impacts to nesting raptors, to develop appropriate buffer zones around breeding territories, and to develop mitigation measures for impacts to raptors.	Use on all proposed projects wind energy projects.	January – May below 4000 ft. elev. and April – July above 4000 ft. elev.	
Migration Counts	To provide baseline data on species, abundance, and timing of annual fall migration routes in relation to proposed wind turbine sites: to microsite turbines to reduce potential impacts to migration birds, to develop appropriate buffer zones away from migration pathways, and to develop mitigation measures for impacts to migratory birds.	Use when a migratory corridor is thought to occur on or near the project site.	September 15 – October 31	Cat. 1: NA Cat. 2: NA Cat. 3: 2 years Cat. 4: 3 years
Small Bird Use Counts	To provide a relative density estimate of breeding songbirds, to determine whether a project poses a significant indirect impact to songbird populations, such as displacement, avoidance, or loss of special status or species of concern breeding habitat.	Use when one or more small birds of special status or species of concern is thought to occur on or near project site.	April – July (most of AZ); February – May at lower elevations (<2000 ft) in desert regions	Cat. 1: NA Cat. 2: 1 year Cat. 3: 2 years Cat. 4: 3 years
Area Searches	To sample the entire avifauna of a wind resource area, including small and local habitats.	Use when one or more secretive or otherwise difficult to detect special status or species of concern is thought to occur on or near the project site	April – July	Cat. 1: NA Cat. 2: 1 year Cat. 3: 2 years Cat. 4: 3 years
Winter Bird Counts	To sample the project area for birds known to concentrate in high numbers during the winter in Arizona.	Use at project sites in or near grasslands, agricultural areas, pinyon pine/juniper habitats, where open bodies of water occur within a $\frac{1}{2}$ mile of the project footprint.	Mid-Nov – mid-March	Cat. 1: NA Cat. 2: 2 year Cat. 3: 3 year Cat. 4: 3 year

Minimum Pre-construction Bird Surveys by Project Category

Category 1:

Large Bird Use Counts Raptor Nest Searches Migration Counts Small Bird Use Counts Area Searches Winter Bird Counts

Category 2:

Large Bird Use Counts Raptor Nest Searches Migration Counts Small Bird Use Counts Area Searches Winter Bird Counts

Category 3:

Large Bird Use Counts Raptor Nest Searches Migration Counts Small Bird Use Counts Area Searches Winter Bird Counts

Category 4:

Large Bird Use Counts Raptor Nest Searches Migration Counts Small Bird Use Counts Area Searches Winter Bird Counts 1 year 1 year NA (If a migration route occurs within or near project(or topography indicates it may), it is no longer Category 1) NA (If special status or species of concern are thought to occur on or near project, it is no longer Category 1) NA (If special status or species of concern are thought to occur on or near project, it is no longer Category 1) NA (If special status or species of concern are thought to occur on or near project, it is no longer Category 1) NA (If your project occurs in or near grasslands, agricultural areas, pinyon pine/juniper habitats where open bodies of water occur within a ¹/₂ mile of the project footprint or open bodies of water, it is no longer Category 1)

- 1-2 years
 1-2 years
 NA (If a migration route occurs within or near project(or topography indicates it may), it is no longer Category 2)
 1 year (Only if special status or species of concern thought to occur or unexpectedly discovered during LBUC)
 1 year (Only if secretive special status or species of concern are missed during LBUC or SBUC)
 2 year (Only if your project occurs in or near grasslands, agricultural areas, pinyon pine/juniper habitats where open bodies of water occur within a ¹/₂ mile of the project footprint or open bodies of water)
- 2 years
 2 years
 2 years (Only if a migration route is thought to occur within or near project)
 2 years (Only if special status or species of concern thought to occur)
 2 years (Only if secretive special status or species of concern are missed during LBUC or SBUC)
 3 years (Only if your project occurs in or near grasslands, agricultural areas, pinyon pine/juniper habitats where open bodies of water occur within a ¹/₂ mile of the project footprint or open bodies of water)

3 years
2 years
3 years (Only if a migration route is thought to occur within or near project)
3 years (Only if special status or species of concern thought to occur)
3 years (Only if secretive special status or species of concern are missed during LBUC or SBUC)
3 years (Only if your project occurs in or near grasslands, agricultural areas, pinyon pine/juniper habitats where open bodies of water occur within a ¹/₂ mile of the project footprint or open bodies of water)

Reporting

Report #2: Preliminary Site Screening

Once the project category has been designated and the *Preliminary Site Screening Report* has been completed and AGFD and other appropriate agencies have agreed to its conclusions, project proponents should draft a study plan for measuring pre-construction data on bats and birds. The study plan should be drafted in coordination with, and submitted to, AGFD and appropriate federal agencies. Tables 1 and 2 in Chapter 3 should guide project proponents on types of data to collect and the duration the data needs to be collected, depending on which Category a project is deemed. Proponents should use the most current scientific data to determine methodologies for data collection as previously outlined in this chapter. Some of the data collected may include:

- *Bats:* acoustic detections, mist netting, roost surveys, and visual monitoring.
- *Birds:* bird use counts, migration counts, raptor nest searches, small bird counts, area searches, and/or winter bird counts.

Report #3- Annual reports of pre-construction data

Once a pre-construction study plan has been evaluated, AGFD recommends project proponents draft annual reports for ongoing pre-construction data collection and submit those within six months from the last season data collection occurred. Information in the annual reports should include but not be limited to:

- A yearly/seasonal synthesis of bat and bird data separated out by technique used to measure these variables.
- A discussion of the effectiveness of the techniques and whether the study plan needs to be modified.
- A re-evaluation of the impact analysis.
- A discussion on mitigation measures should there be potential effects to wildlife.
- A discussion and/or justification of the Category chosen.

Where to Submit Bat and Bird Data and Reports

AGFD encourage data owners to share raw data and reports by submitting results to PEP. Please e-mail a complete dataset with metadata and reports to <u>pep@azgfd.gov</u> or mail on a CD to the following address:

Arizona Game and Fish Department -WMHB Project Evaluation Program 5000 W. Carefree Highway Phoenix, AZ 85086

Please specify any viewing restrictions or applications required and any information that may be considered proprietary or confidential. AGFD requests the following necessary elements of data submittals: 1) electronic format, 2) geographic locations of biological observations including projected or geographic coordinate system and datum, 3) attributes defining observational data, 4) metadata and 5) monitoring reports (preferably in PDF format).

CHAPTER 4: IMPACT ASSESSMENT AND MITIGATION

This chapter discusses approaches to assess impacts to bats and birds that surveys revealed during the pre-construction phase of the wind energy project and to select the best measures for avoiding, minimizing, or mitigating those impacts. AGFD encourages project proponents to avoid impacts whenever possible. When not possible, minimization and mitigation are necessary conservation measures to counter the effects the project may have on wildlife and their habitats.

Evaluation and Determination of Impacts

This section provides a description of the types of impacts associated with wind energy development. Impacts can be categorized as "direct," "indirect," or "cumulative."

Direct Impacts

For purposes of these *Guidelines*, "direct" impacts refer to bat and bird collisions with wind turbine blades and met towers. Direct impacts are determined by reviewing all of the preconstruction data to evaluate which species may collide with turbines and which non-biological factors (e.g. topographic, weather, and turbine design features) may contribute to this risk. The presence of special status species may be enough to determine that there are potential impacts. Turbine design characteristics and proposed siting locations are two factors known during the impacts analysis and should be considered in assessing potential risk. Some factors are presented with the understanding that information is lacking about their contribution to fatality risk, so it is incumbent upon biologists making impact determinations to be up to date on the latest research. To learn of research advances, regularly consult the NWCC Wildlife Workgroup website (www.nationalwind.org/workgroups/wildlife/) and Bat and Wind Energy Cooperative website (http://www.batsandwind.org/).

Indirect Impacts

Indirect impacts to bats and birds from wind energy projects can include disturbance of local populations, displacement or avoidance of the site, and disruption to migratory or movement patterns (NWCC, 2004). To date, displacement and site avoidance impacts have not been evaluated in Arizona, but have been in other areas. Several studies have been published on the displacement of grassland breeding songbirds and other birds (e.g. shorebirds, waterfowl) due to wind development. Some studies have documented decreased densities and avoidance by grassland songbirds, while others have looked at the relationship between nest occupancy and placement of turbines. Most of these studies do not conclusively establish that a reduction in use of an area is due to avoidance (indirect impact) versus the reduction in a local population due to collisions with turbines (direct impact). Whether it was a direct or indirect impact, studies have documented a reduction in nest occupancy near turbines.

In contrast to avoidance, indirect impacts may also result in the attraction of wildlife species due to construction and operations activities as well as changes in land use (e.g. changes in grazing practices, disturbance of soil, or introduction of weeds) attracting prey species such as insects

and small mammals. These prey species may in turn attract bats, raptors, and insectivorous birds to the vicinity of wind turbines, putting them at increased risk of collision. Biologists should be aware of these potential impacts and recommend construction and management practices to minimize activities attracting prey and predators to the wind turbine site.

Cumulative Impacts

A cumulative impact analysis considers a project's incremental impacts combined with the impacts of other land use projects. If the lead permitting agency finds a particular project's incremental impacts to be significant, then the project proponent should mitigate for its portion of the cumulative effect. The findings of the analysis should be reported to the AGFD and USFWS so appropriate mitigation and avoidance measures can be identified. AGFD will review the report for identification of avoidance measures.

Assessing cumulative impacts to bats and birds is difficult because population viability data are not available for most species. Furthermore, it is difficult to establish an appropriate geographic scope for a cumulative impact analysis, to secure comprehensive information on existing and planned projects, and to gauge the relative contribution of a project's impacts compared to past, present, and future projects. Cumulative impact analyses for wind energy projects should focus on potential impacts to bat or bird populations over the entire estimated operational life of the project. The level of detail in a cumulative analysis does not need to be as great as the project's direct impact analysis, but should reflect the severity and likelihood of occurrence of the potential impacts. Standards of practicality and rationality should guide the cumulative impact discussion. While the cumulative impacts of a project may be difficult to determine, do not discount the impacts of a project based on relative size. The addition of one small wind energy project in an existing wind resource area may seem trivial, but requires evaluation of the potential cumulative impacts of an increasing number of projects, regardless of project size. An adequate analysis of cumulative impacts on special status bat or bird species should include the following steps:

- 1. Identify the species warranting a cumulative impact analysis, including any species which a determination of potentially significant impacts exists. Assess the baseline population of the relevant species, as well as whether the population is resident, seasonally breeding, migratory, or wintering and whether it is stable, increasing, or decreasing. The assessment should include a discussion of natural and anthropogenic factors contributing to population trends.
- 2. Establish an appropriate geographic scope for the analysis and provide a reasonable explanation for the geographic limitations used. The geographic scope of the analysis will generally include a larger area than the project site. Cumulative impacts could apply to the bats and birds within and immediately adjacent to the wind project, migratory pathways or in populations or subpopulations some distance away due to changes in immigration and emigration.
- 3. Compile a summary list of past, present, and future projects within the specified geographical range that could impact the species, including construction of transmission lines and other related wind energy infrastructure. The list of projects should include other wind projects as well as other projects which may involve habitat loss, collision fatalities, or blockage of migratory routes that could impact species under consideration.

The project summary should describe the environmental impacts of each individual project on the species and provide references for information about other projects.

- 4. Assess the impacts to the relevant bat or bird species from past, present, and future projects. The analysis should use population trend information and regional analyses available for the species.
- 5. Identify impact avoidance, minimization, or mitigation measures to the species, and make a determination regarding the significance of the project's contributions to cumulative impacts. The determination should include an evaluation of the cumulative impacts the project and neighboring projects may have on the local or regional species population or the species as a whole. For some projects, the only feasible mitigation for cumulative impacts may involve the adoption of ordinances or regulations or implementation of a regional mitigation plan, rather than the imposition of conditions on a project-by-project basis.

Impact Assessment Approaches

The goal of collision risk assessment is to determine whether overall bat and avian fatality rates are low, moderate, or high relative to other projects, and to provide measures of overall bat and avian casualties attributable to collisions with wind turbines. Information on bat and bird use from the pre-construction studies can be used to perform a qualitative assessment of risks. A qualitative risk assessment determines whether high bat or bird use may represent a fatal flaw of a proposed project and helps to develop studies to better evaluate risk. The next level of a risk analysis is to make the assessment more quantitative by collecting data on the abundance, spatial, and temporal distribution and behavior of bats and birds in areas where they may be at risk of collision. This information is then compared to existing data on fatalities at wind resource areas. For all quantification of risk and fatality estimates, apply a uniform metric of bat or bird fatalities per megawatt (MW) of installed capacity per year.

Avoiding or Minimizing Impacts

Wind development has the potential to directly and indirectly affect wildlife species. Examples of these effects are: small and large scale habitat fragmentation, displacement, introductions of invasive plant species, behavior modifications, and direct loss of habitat. Avoidance criteria are best applied during pre-construction site selection (macrositing) and during micrositing. Good macrositing decisions are essential for choosing an acceptable site or portion of a site.

Once a site is selected, micrositing efforts, such as appropriate placement of turbines, roads, power lines, and other infrastructure can avoid or reduce potential impacts to bats, birds, and other biological resources. Each wind energy project site is unique, and no one recommendation will apply to all pre-construction site selection and layout planning. However, consideration of the following elements in site selection, turbine layout, and development of infrastructure for the facility can be helpful to avoid and minimize impacts. In addition to the recommendations described below. consult *Mitigation* Toolbox. the NWCC's www.nationalwind.org/publications/wildlife/Mitigation Toolbox.pdf, for a compilation of mitigation measures which can be used to minimize or eliminate impacts to wildlife resulting from the design, construction, and operation of the wind project (NWCC, 2007).

Map Baseline Information

Pre-construction studies must be sufficiently detailed in order to create maps of special status species habitats (e.g. wetlands or riparian habitat, oak woodlands, large, contiguous tracts of undisturbed wildlife habitat, raptor nest sites) as well as other local species movement corridors (e.g. bats, birds, deer, elk, pronghorn, prairie dogs, badgers, gray/kit fox den sites) that are used daily, seasonally, or year-round, and winter bird concentrations. Use these maps, as well as others, to show the location of sensitive resources, to establish the layout of roads, fences, and other infrastructure to minimize habitat fragmentation and disturbance. Listed below are Best Management Practices for avoiding, minimizing, and mitigating impacts to wildlife:

Minimize Habitat Disturbance and Fragmentation

- Avoid using or degrading high value or large intact habitat areas. Use agriculture lands or other disturbed areas when possible.
- When disturbed areas are not an option, high quality wildlife habitat should be avoided (e.g. wetlands or riparian habitat, oak woodlands, large, contiguous tracts of undisturbed wildlife habitat, raptor nest sites). Disturbed areas should be returned to the original grade and revegetated following construction.
- Staging areas and construction sites should be located in previously disturbed areas and revegetated when construction is completed.
- Use existing roads for met tower and/or turbine access when possible.
- When new roads or two-tracks must be constructed, minimize habitat fragmentation by:
 - i. creating the road through cross-country travel versus blading (check local land management agency for cross-country travel regulations);
 - ii. constructing the minimum footprint (road width) and number of roads needed to maintain the facility.
- Close, obliterate and revegetate any roads constructed for the project which are not necessary for facility maintenance after tower construction.
- Roads will be located, designed, constructed, reconstructed, used, maintained and reclaimed so as to:
 - i. control or prevent erosion, siltation, and air pollution by vegetating or otherwise stabilizing all exposed surfaces;
 - ii. control or prevent damage to fish, wildlife, or their habitat and related environmental values;
 - iii. prevent or control damage to public or private property.
- Any new road access or restriction (year-round or seasonal) should be coordinated with AGFD, especially where disturbance to wildlife and their habitat may occur as a result of public use of the road, or when hunting season is occurring.

Vegetation Removal and Reclamation

• Coordinate plant salvage efforts with the Arizona Department of Agriculture, in accordance with the Arizona Native Plant Law.

- Do not plant aggressive, non-native grasses (e.g. intermediate wheatgrass, pubescent wheatgrass, crested wheatgrass, smooth brome) in seed mixes. Use native species which approximate the pre-disturbance plant community composition.
- Contact the applicable land management agency regarding guidelines for revegetation efforts.
- Fence livestock out of newly reclaimed areas until proper vegetation cover is achieved (consult AGFD for wildlife friendly fencing standards).

Noxious Weed Management

- Develop an Adaptive Weed Management Plan.
- Assume immediate responsibility for the control of all noxious weeds resulting from surface disturbances.
- Sanitize undercarriages of vehicles to remove weed seeds, and limit weed transport to other sites.

Establish Buffer Zones to Minimize Collision Hazards

If pre-construction studies show the proposed facility could pose a bat or bird collision hazard, establish non-disturbance buffer zones to protect raptor nests, bat roosts, areas of high bat or bird use, special status species habitat, or wintering bird concentrations. For example, proposed wind energy project sites near water and/or riparian habitat in an otherwise dry area could increase the number of bat and bird collisions; therefore, projects should not be placed in these types of areas. Determine the extent of the buffer zone in consultation with AGFD, USFWS, the Federal land management agency (if applicable), and biologists with specific knowledge of the affected species.

Seasonal Timing Limitations

Construction of wind development infrastructure could temporarily or permanently displace breeding and/or wintering wildlife species. Due to the difference in elevation across Arizona, wildlife species breed and/or winter at different times across the state. Therefore, project proponents should work with AGFD for site-specific breeding and wintering seasonal timing limitations for species such as mule deer, pronghorn, and elk.

Reduce Impacts with Appropriate Turbine Layout

Pre-construction studies must be sufficiently detailed to establish normal movement patterns of bats and birds in order to make micrositing decisions about turbine configuration. Turbine alignments separating bats or birds from their daily roosting, feeding, or nesting sites, or those located in high bat or bird use areas can pose a collision threat.

Assessing the impacts of turbine siting and determining appropriate turbine placement requires a thorough understanding of the distribution and abundance of bats and birds at the proposed site, as well as site specific knowledge of how wildlife interacts with landscape features. Wind turbine siting along certain topographic features contributes substantially to bat and bird fatalities (e.g., ridgelines, mountain saddles, ridge summits, valleys, rivers, canyons, cliffs, fissures). Careful siting of new wind turbines which incorporate this knowledge could substantially reduce fatalities (Orloff and Flannery,1992 and 1996; Smallwood and Thelander, 2004 and 2005; and

Smallwood and Neher, 2004). Locating wind turbines away from the these features may lower bat and bird fatality rates (Richardson, 2000, Williams et al., 2001, McCrary et al. 1983).

- Maximize use of flat land and gentle slopes.
- When ridges, canyons, cliffs, and fissures are within the project vicinity, offset the turbines away from the geologic features.
- Avoid placing strings or clusters of towers close to prairie dog colonies.
- Use cluster and/or string designs to reduce gaps. Towers in groups or strings cause fewer mortalities than lone towers. Perhaps due to the visual disturbance causing raptors and birds to fly around the wind farm as opposed to flying through it.
- Minimize or eliminate single towers or cluster designs less than 4 towers.
- Add non-bladed pylons at the ends of large cluster strings. Increased mortality occurs at string ends. By placing less lethal structures at the ends, birds are more likely to fly around the strings without incident.

Minimize Ground Disturbance near Turbines

Areas around turbines and along roads disturbed by construction and operations activities may provide habitat for prey species such as insects and small mammals. Increases in prey availability may in turn attract bats, raptors, and insectivorous birds, putting them at increased risk of collision. Project proponents should be aware of these potential impacts when reviewing the site design and recommend construction and management practices to minimize grounddisturbance activities that may attract prey and predators.

- Avoid riprap around towers. Debris piles invite a variety of prey species into an area, which attract raptors.
- Coordinate with AGFD on any plans that involve the elimination or reduction of burrowing animals in the project area.

Avoid Lighting that Attracts Bats and Birds

How bats and birds respond to lighting is poorly understood. Night migrating songbirds are apparently attracted to steady-burning lights at communications towers and other structures, increasing the potential for large scale fatality events (Kerlinger, 2004). Research by Evans et al. (2007) indicates that the color of light and whether it is steady or flashing makes a significant difference in whether night migrating birds aggregate around tall, lit structures.

While red lights have been blamed for bird fatalities at tall TV towers, the Evans et al. (2007) study indicates that for birds migrating within cloud cover, blue, green, or white light would be more likely to induce bird aggregation and associated fatality. Evans et al. concluded that while white flashing lights are relatively safe, red flashing lights with a long dark interval and short flash on-time would likely be the safest lighting configuration for night flying birds. Bats and nighthawks are known to feed on concentrations of insects at lights (Fenton, 1997). Thus, any source of lighting that attracts insects may also attract bats at a wind development. No studies have found differences in bat fatalities between turbines equipped with red, flashing Federal Aviation Administration (FAA) lights and those that were unlighted (Arnett, 2007). Under current FAA guidelines (FAA, 2007; http://oeaaa.faa.gov), anyone proposing construction of structures above a certain height must notify the FAA 30 days prior to construction and in that

notification should specify the type of lighting desired at the proposed structure. Plans for lighting should balance FAA requirements with protection of bats and birds.

- Use only red or dual red and white flashing lights with the minimum "on" period for turbines instead of steady burning lights.
- Keep lighting at both operation and maintenance facilities and substations to the minimum required to meet safety and security needs.
 - i. Use white lights with sensors and switches that keep the lights off when they are not required.
 - ii. These lights should be hooded and directed to minimize backscatter, reflection, skyward illumination, and illumination of areas outside of the facility or substation.

Minimize Power Line Impacts

To prevent avian collisions and electrocutions, place all connecting power lines associated with the wind energy development underground, unless burial of the lines would result in greater impacts to biological or archeological resources.

- Follow existing disturbed areas during installation to minimize habitat alterations. In low areas where the power line crosses drainages, the soil should be compacted to reduce the potential for erosion.
- Trenching and backfilling crews should be close together to minimize the amount of open trenches at any given time.
- Trenching should occur during the cooler months (October March) when wildlife is less active. However, there may be exceptions (e.g. critical wintering areas) that need to be assessed on a site-specific basis.
- Avoid leaving trenches open overnight.
- Where trenches cannot be back-filled immediately, escape ramps should be constructed at least every 45 meters. Escape ramps can be short lateral trenches or wooden planks sloping to the surface. The slope should be less than 45 degrees (1:1). Trenches that have been left open overnight should be inspected and animals removed prior to backfilling.

All above-ground lines, transformers, or conductors should fully comply with the Avian Power Line Interaction Committee (APLIC) 2006 standards to prevent avian fatality, including use of various bird deterrents and avian protection devices.

Avoid Guy Wires

Guyed structures are known to pose a hazard to birds, especially if lighted for aviation safety or other reasons. Communication towers and permanent met towers should not be guyed at turbine sites. If guy wires are necessary, then use bird deterrents as previously addressed.

Mitigation

Project proponents and permitting agencies should ensure that appropriate measures are incorporated into the planning and construction of the project to avoid or minimize impacts as

much as possible. If these measures are insufficient to avoid estimated impacts to bats and birds, mitigation can be used to offset such impacts, including cumulative impacts. The following potential mitigation options are known to protect and enhance bat and bird populations at biologically appropriate locations when properly designed and implemented:

- Funding wildlife research
 - \rightarrow Studies of displacement
 - \rightarrow Population impacts
 - \rightarrow Wildlife movement and behavior
- Offsite conservation and protection of essential habitat
 - \rightarrow Nesting and breeding areas
 - \rightarrow Foraging habitat
 - \rightarrow Roosting or wintering areas
 - \rightarrow Migratory rest areas
 - \rightarrow Habitat corridors and linkages
- Offsite conservation and habitat restoration
 - \rightarrow Restored habitat function
 - \rightarrow Increased carrying capacity
- Offsite habitat enhancement
 - \rightarrow Predator control program(s)
 - \rightarrow Exotic/invasive species removal

Although impacts may occur, the ability to mitigate for them can determine whether a project is supported by AGFD. Feasible mitigation is recommended by AGFD if it will serve to minimize a project's effect on wildlife populations and their habitat. Mitigation is site- and species-specific, and must be formulated for each individual project. Mitigation should have a biological basis for ensuring protection or enhancement of the species affected by the project.

Mitigation can involve the purchase of land through fee title, or purchase of conservation easements, or other land conveyances for the permanent protection of the biological resources on these lands. The purchased land or easements should have biological value equal to or higher than the land lost for the target species affected by the wind energy project. Please refer to AGFD's Conservation Easements Fact Sheet for more information at http://www.azgfd.gov/hgis/pdfs/LandsConservationEasement.pdf.

Development of effective mitigation measures should involve the AGFD, permitting agencies, project proponents, USFWS, and the affected public stakeholders. Since a project's operational fatalities cannot be forecast with precision, AGFD and/or the lead permitting agency may be unable to make some mitigation decisions until fatality data have been collected. However, the general terms for future mitigation, the triggers or thresholds for implementing such mitigation, and the study designs to monitor for those triggers should be developed prior to issuing final permits. If operational impacts exceed the threshold specified in the permit, additional mitigation would be necessary. Any additional mitigation should be well defined and feasible to implement, so the permittee will have an understanding of any potential future mitigation requirements.

Regardless of the form of mitigation, the permitting agency should establish a nexus between the level of impact and the amount of mitigation. Unlike habitat impacts in which an acre of habitat loss can be compensated with an appropriate number of acres of habitat protected or restored, bat and bird collisions with wind turbines are cumulative impacts that do not suggest an obvious mitigation ratio. These impacts can extend well beyond the local environment because the affected bats and birds are often migratory and far ranging, sometimes coming from out of state or out of country. Finally, fatalities can vary greatly between project sites and from year to year. Under these circumstances, it is difficult to identify acreage of land that offers mitigation value for some quantity of bat or bird fatalities. Consult with AGFD and USFWS in development of the ratios and fees to be used in establishing these compensation formulas, because all of these methods require some forecasting of impacts over the life of the project based on preconstruction studies.

Funding wildlife research is one potential mitigation option with long-term benefits. The more knowledge about wildlife response to wind energy development in Arizona, the more effective recommendations can be made to avoid/minimize/mitigate impacts. When considering research as a mitigation option, consult with AGFD to help design and conduct investigations. AGFD has identified the following top wind-wildlife research needs in Arizona:

- Monitor the movement patterns of resident raptors (e.g. nesting golden eagles, red-tailed hawks) prior to the wind project's construction in order to aid in tower placement.
- Identify and map the major migratory pathways of raptors and bats in Arizona.
- Determine patterns of migration (e.g. time of year, time of day) by bats and birds in Arizona.
- Identify the temporal and spatial patterns of bat activity at proposed wind energy sites.
- Determine the effect of wind turbine size and configuration on bat and bird mortality.
- Evaluate the movement and behavior patterns of select wildlife species (e.g. ungulates, grassland passerines, raptors) pre- and post-construction.
- Evaluate the efficacy of bird strike diverters used on guyed wire towers.
- Develop standardized before-after/control-impact study protocols for bat and bird mortality studies in Arizona.
- Identify the impacts of wind development infrastructure (e.g. roadways, high voltage wires, electrical substations) on wildlife connectivity.
- Develop and evaluate predictive models that forecast wildlife fatalities prior to wind energy development at the project site.
- Determine the potential effects of a proposed wind project on the demographics of select wildlife species.
- Identify the causes of bat and bird mortalities at wind project sites; develop and evaluate potential mitigation procedures and/or devices.

Operations Impact Mitigation and Adaptive Management

Operations impact mitigation and adaptive management generally occur only if the level of fatalities at a project site was unanticipated when the project was permitted, and therefore,

measures included in the permit are inadequate to avoid, minimize, or compensate for bat or bird fatalities. Once a project is operating, it is difficult to modify turbine site layout. Developing contingency plans to mitigate high levels of unanticipated fatalities become important when choices for operational impact avoidance or minimization are so limited. To avoid open-ended conditions which are difficult for developers to include when planning for project costs and timing, establish minimization measures and mitigation that could be used for unexpected impacts as well as the thresholds which will trigger these actions.

Determine these measures and mitigation early in the process. In extreme cases, the compensation specified in the permit may not be adequate for high levels of unanticipated impacts, and project operators may need to consider operational and facility changes. For example, if a Category 3 site is developed without resolving uncertainties about potential risk to bats and birds through pre-construction and operations monitoring studies, adaptive management may be a necessary tool to reduce impacts to the level described in permit conditions. The adaptive management process recognizes the uncertainty in forecasting impacts to bats and birds and allows testing of options as experiments to achieve a goal and determine impact avoidance, minimization, and mitigation effectiveness. These options include maintenance activities or habitat modification to make the site less attractive to at-risk species and seasonal changes to cut-in speed. During the bat migratory period, limited and periodic feathering of wind turbines during low wind nights may help avoid impacts to bats. If multi-year monitoring documents high levels of fatalities, removal of problem turbines or seasonal shutdowns of turbines may be options if other minimization measures are ineffective in reducing fatalities.

CHAPTER 5: POST-CONSTRUCTION MONITORING AND REPORTING

This section of the *Guidelines* describes the standardized techniques recommended for collecting, interpreting, and reporting post construction monitoring data. After data from initial pre-construction surveys is collected, laws and permitting requirements are met, and impact and mitigation measures are in place, it becomes necessary to evaluate the potential long-term effects of met towers and wind turbines on wildlife, specifically to bat and avian species. It is necessary to collect this information in order to estimate the direct and indirect impacts and how these may change over time.

It is important to collect post-construction data at wind turbine and met tower sites in order to assess and compare:

- Wildlife use data and impact estimates from the pre-construction studies,
- Cumulative impacts from other wind energy projects,
- Avoidance, minimization, and mitigation measures implemented in the preconstruction phase, and
- Overall bat and bird fatality rates and how these rates relate to other projects.

In general, post-construction monitoring consists of ongoing bat and bird use surveys and counts of bat and bird carcasses in the vicinity of wind turbine bases. In order to best measure effects, post-construction monitoring should be directly comparable to pre-construction, therefore the same techniques should be used in both the pre and post-construction monitoring (see Tables 3 (birds) and 4 (bats) for exceptions). Post-construction monitoring should also include carcass searches and the associated searcher bias estimation.

Post-construction Monitoring

Where should monitoring occur?

Wind development can occur within a variety of wildlife habitats, at varying scales of production; therefore, it is recommended post-construction monitoring occur at all wind projects. In addition, there may be areas requiring more intensive monitoring due to the absence of existing information or significant biodiversity. This would include those projects classified as Category 3 or 4 in <u>Chapter 2</u>, or projects adjacent to significant areas such as Important Bird Areas (<u>http://www.aziba.org</u>), AGFD Wildlife Areas, (<u>http://www.azgfd.gov/outdoor_recreation/WildlifeViewingAreas.shtml</u>), or National Wildlife Refuges (<u>http://www.fws.gov/southwest/refuges/arizona/azrefuges.html</u>). Refer to Tables 3 and 4 for information about type and duration of operations monitoring techniques relative to Project Category.

When should monitoring begin?

Post-construction monitoring should begin immediately after met towers (see Met tower guidance, <u>Appendix C</u>) and/or wind turbines are constructed in order to evaluate initial effects. While some local wildlife species may adjust to the presence of wind-related structures over

time, they may be initially affected by new structures within their home range. As a result, some fatalities or injuries may occur immediately after construction and should be captured by post-construction monitoring.

When rare species are not present and/or post-construction monitoring is not plausible (e.g., bad weather), AGFD recommends data collection begin the next season or period in which preconstruction data was collected. For example, if wind structures were constructed in winter, data collection would need to start the following spring breeding season.

For consistency, these monitoring periods should be the same as those in the pre-construction data collection period in order to make direct comparisons (See <u>Chapter 3: Pre-construction</u> <u>Survey Protocols</u>). Monitoring should be emphasized during wildlife breeding seasons and spring/fall migration periods. Winter sampling should also be included since wintering grounds in Arizona are important for some wildlife locally and nationwide. The duration of monitoring should be sufficient to determine if pre-construction estimates of impacts were accurate. See Table 3 & 4 for a summary of post-construction monitoring recommendations.

How should monitoring occur?

It is recommended that post-construction monitoring consist of a combination of estimating presence and activity of bat and avian species at wind structures, assessment of fatalities, and quantifying displacement due to wind structures. Kunz et al. (2007) recommends post-construction monitoring for bats and birds address two objectives:

- 1. Search protocols be conducted in such a way that they can be compared across different landscapes and habitats, and
- 2. Protocols be implemented to measure and establish patterns of fatalities relative to several variables such as weather, turbine characteristics, and other environmental variables in the post-construction monitoring.

Determining Bat and Bird Abundance and Behavior During Operations

Estimating Presence and Activity Post-construction (Bats and Nocturnal Birds)

The purpose of post-construction monitoring is to obtain data that can be compared with preconstruction survey data, evaluate the effectiveness of mitigation measures, and assess fatalities at wind turbines (Kunz et al. 2007). The guidance document entitled *Assessing Impacts of Wind-Energy Development on Nocturnally Active Birds and Bats* provides methods to assess impacts of wind energy on nocturnal bats and birds. Kunz's methods include:

- 1. Visual methods such as night vision imaging, thermal infrared imaging, and radar,
- 2. Acoustic monitoring of migrating and non-migrating bats and birds using sophisticated microphones and bat detectors, and
- 3. Radio telemetry techniques.

Carcass Searches

Estimating Fatalities of Bats and Birds:

Carcass surveys are an important tool for assessing mortality in the turbine area. It is recommended that carcass searches be done at no less than 30% of turbines and met towers at large sites, and at smaller sites, every tower-base should be searched. Turbines sampled should represent a variety of the habitat features and be located throughout the project footprint. The search area should have a width equal to the maximum rotor tip height (e.g. a turbine that is 400 feet tall, the search radius should be 200 feet from the base of the turbine). Kerns et al. (2005) found bats were located >80% of the time within half the maximum distance from the top of the rotor to the ground. In addition, searches should begin at sunrise to minimize carcass loss by early morning scavengers. Although there are multiple approaches to doing carcass searches (e.g. line transects, circular plots), they can all be scientifically reliable as long as the sampling bias is quantified (Kunz et al.2007). It is recommended that developers and consultants work directly with AGFD and USFWS to develop a monitoring design appropriate for a given site.

Collecting Carcass Data

Collecting bats and birds during carcass counts can provide data about the geographical source and abundance of resident and migratory populations (Note: Scientific Collecting License is required by AGFD to handle native animals). Record the species information, which turbine they were collected beneath (e.g. mid-row or end row), and if possible, photograph the specimen. Since AZ and CA have some overlap in raptor species, it may be helpful for searchers to use the Energy Commission's 2005 Guide to Raptor Remains: A photographic guide for identifying the species California available remains of selected of raptors at www.energy.ca.gov/2005publications/CAC-500-2005-001/CEC-500-2005-001.PDF.

Frequency of Carcass Searches

Since bat and bird carcasses are readily scavenged and easily overlooked, at least 30% of turbines at a given site should be searched daily during seasons when bats are most active (April to October) to identify potential problem areas. If it is not possible to survey all turbines each day, then a staggered pattern search should be conducted to ensure some turbines are searched each day over a longer period (Arnett 2005). If it is not possible to search on a daily basis, then searches should be conducted on a systematic schedule of days (e.g. every 3rd, 7th, or 14th day), with an effort to conduct more intensive daily searches during spring and autumn migratory periods (Kunz et al. 2007).

With respect to fatality estimates, it should be noted that important sources of field sampling bias must be taken into account (Wobeser and Wobeser 1992, Philibert et al. 1993, Anderson et al 1999, Morrison 2002, Kunz et al. 2007). The following section defines these biases and offers methods in which to minimize them.

- *Bias #1:* Fatalities occur on a periodic, clustered basis instead of more evenly distributed. This may happen due to weather events, flushes of migratory movement, and/or habitat use patterns.
- *Correction:* In order to account for fatalities occurring on a periodic (clustered) basis, or to determine a specific goal, such as the effect of weather on fatalities during the bat

migratory period (July to August-October), search plots should be done on a nightly basis during a portion of the survey period and well-distributed throughout the site. If nightly surveys are not reasonable throughout the entire survey period due to site location, bad weather, etc, clustering a sub-period of nightly surveys will help address this problem.

- *Bias #2:* Carcasses are removed by scavengers prior to search effort. All wind energy sites will be inhabited by a variety of species of scavengers; therefore, it is important to determine site-specific scavenging rates.
- *Correction:* Conducting carcass removal trials will determine scavenging rates and assist in estimating more accurate fatality estimates in a given area (Smallwood 2007, CA guidelines, others). It should be noted scavenging will vary temporally and spatially from site to site, therefore estimating scavenging rates between sites is discouraged. Several wind sites have conducted scavenging trials and found using small birds as surrogates for bats may not be recommended (Erickson et al. 2003, Johnson et al. 2003). However, if bat carcasses are not available, small birds may be used. It is important to conduct multiple scavenger trials, as one is not typically representative. Lastly, if scavenging trials indicate high levels of carcass removal, it may become necessary to conduct more frequent carcass searches.
- *Bias #3:* Differences in searcher detection. Depending on individual searcher variation and site conditions (e.g., vegetation characteristics), detection of carcasses will vary.
- *Correction:* Incorporate estimates of searcher detection from previous studies (Smallwood 2007) in order to more accurately estimate fatality. In addition, the use of trained dogs for increased detection is recommended (Arnett 2006).
- Bias #4: Fatalities or injured bats or birds may move outside of search plots.
 - **1.** *Correction:* Although there is little relevant data per unit time to measure crippling bias (CA guidelines), AGFD recommends searchers conduct stratified random searches outside of the "regular" search zone in order to determine if there are towers that may be higher risk.

Technique	Purpose	When to Use	Seasons	No. Years Recommended
Carcass Searches	To assess mortality in the turbine area.	Daily during high activity seasons or systematically (every 3 rd , 7 th , 14 th day, etc.) during migratory periods.	In general, April – October (higher elevations); lower elevations may warrant year round surveys	Cat. 1: 1 year min Cat. 2: 1-2 years Cat. 3: 2 year min Cat. 4: 3 years
Acoustic Detection	Acoustic monitoring provides information about bat presence and activity, as well as seasonal changes in species composition, but does not measure the number of individual bats or population density.	Conduct acoustic monitoring for bats at all proposed wind energy sites.	Samples should be robust during migration (August 16 – October 31); Year- round surveys will yield additional information.	Cat. 1: 1 year min Cat. 2: 1-2 years Cat. 3: 2 year min Cat. 4: 3 years
Mist-Netting	This capture technique can help to distinguish species that are difficult to identify or detect acoustically and to gather additional information such as species, age, sex, and reproductive status of local bat populations in which no other source, short of collecting the bat, can provide. Such information may be relevant in pre-construction studies if the goal is to evaluate potential project impacts to a local bat population.	Use with acoustic monitoring to provide an inventory of the species of bats present at a site (O'Farrell et al., 1999).	In general, April – October (higher elevations); lower elevations may warrant year round surveys	Cat. 1: 3 survey min Cat. 2: 5 surveys min Cat. 3: 7 surveys annual Cat. 4: 9 surveys annual
Roost Surveys	Include an assessment to determine whether known or likely bat roosts in mines, caves, bridges, buildings, or other potential roost sites could occur near proposed wind turbine sites. If active roosts are detected during this assessment, exit counts and roost searches can provide additional information about the size, species composition, and activity patterns for any bat-occupied features near project areas.	Use where potential roost sites occur near proposed wind turbine sites.	Internal Roost Survey: anytime, use caution in winter if the roost could be a hibernaculum; External Roost Survey: Conduct a minimum of 1 survey each season – recognize that absence of activity does not indicate absence of bats	For each category: surveys should be conducted until such time the roost use can be described
Visual Monitoring	Night-vision , thermal infrared imaging , and radar can be used to augment the information from above survey methods.	Use when the information from acoustic monitoring needs to be augmented.	Should be conducted in conjunction with other surveys with a similar time frame	Should be conducted in conjunction with other surveys with a similar time frame

Table 3. Bat Survey Techniques for Post-Construction Monitoring

Table 4. Diurnal Bird Survey Techniques for Post-Construction Monitoring

Technique	Purpose	When to Use	Seasons	No. Years Recommended
Carcass Searches	To assess direct impacts to birds from wind turbines and met towers; to determine patterns and rates of fatality within resident migratory populations; and to assess the effectiveness of micrositing design for turbine locations and other mitigation measures designed for birds.	Use on all constructed wind energy projects. Daily during high activity seasons or systematically (every 3 rd , 7 th , 14 th day, etc.) during migratory periods.	Immediately after turbine construction for site with rare species, April – July otherwise	
Bird Use Counts	To assess small and large bird species composition, displacement, occurrence, frequency, and behavior in relation to wind development operations. Also used to assess the effectiveness of mitigation measures designed for birds.	Use on all constructed wind energy projects. Design surveys with points of unlimited radius and at the small bird use count density (see pre- permitting section).	April – July	For the first 2 years, then throughout the life of the project at 3- year intervals.
Raptor Nest Searches	To provide data on location and activity level of nesting raptors in relation to wind turbine sites, and to assess the effectiveness of mitigation measures designed for raptors.	Use on all constructed wind energy projects because ground disturbance associated with construction can increase prey populations for raptors.	January – May below 4000 ft. elev. and April – July above 4000 ft. elev.	After 5 years then throughout the life of the project at 5- year intervals

Minimum Post-construction Monitoring for Birds by Project Category

Category 1:

Carcass SearchesImmediately after operations begin for 2 consecutive years; long-term monitoring TBDBird Use Counts2 consecutive years; then once every 3 yearsRaptor Nest SearchesOnce every 5 years

Category 2:

Carcass SearchesImmediately after operations begin for 2 consecutive years; long-term monitoring TBDBird Use Counts2 consecutive years; then once every 3 yearsRaptor Nest SearchesOnce every 5 years

Category 3:

Carcass Searches	Immediately after operations begin for 2 consecutive years; long-term monitoring TBD
Bird Use Counts	2 consecutive years; then once every 3 years
Raptor Nest Searches	2 consecutive years; then once every 5 years

Category 4:

Carcass Searches	Immediately after operations begin for 3 consecutive years; long-term monitoring TBD
Bird Use Counts	3 consecutive years; then once every 2 years
Raptor Nest Searches	3 consecutive years; then once every 5 years

Reporting

Report #4- Post Construction Monitoring plan:

Once permits are acquired for a wind project and sufficient information has been collected in the pre-construction phase, AGFD recommends project proponents develop a post-construction monitoring study plan. This monitoring plan should be developed in coordination with appropriate state and federal agencies. Table's 3 and 4 provide guidance on bird and bat survey techniques depending on project site category. Post-construction data should be directly comparable to pre-construction. Types of information needed in this monitoring plan may include:

- Methods to assess the effects of wind turbines on bat and bird populations and how those coincide with monitoring for the established triggers.
- *Bats:* carcass searches (with searcher efficiency trials), acoustic detections, mistnetting, roost surveys, visual monitoring (Table 3).
- *Birds:* carcass searches (with searcher efficiency trials), bird use counts, migration counts, raptor nest searches, small bird counts, area searches, winter bird counts (Table 4).

Report #5- Annual and Long Term Monitoring reports:

Once a post construction monitoring study plan has been developed, AGFD recommends project proponents draft an annual report for ongoing post-construction data collection. Annual reports should be yearly at first, then at intervals determined by the category to which the project belongs (see Tables 3 and 4). AGFD requests annual reports be submitted within six months from the last season's data collection. AGFD recommends project proponents submit an annual report of ongoing post-construction data. Annual reports should cover the full calendar year and include the following:

- Synthesis of bat and bird fatality and carcass search data.
- Comparison of these results to other areas.
- A discussion of the effectiveness of the techniques and whether aspects of monitoring need to be modified.
- A discussion on mitigation measures and whether they are sufficient to mitigate effects.

Where to Submit Bat and Bird Data and Reports

AGFD encourage data owners to share raw data and reports by submitting results to the PEP. Please e-mail a complete dataset with metadata and reports to pep@azgfd.gov or mail on a CD to the following address:

Arizona Game and Fish Department -WMHB Project Evaluation Program 5000 W. Carefree Highway Phoenix, AZ 85086

Please specify any viewing restrictions or applications required and any information that may be considered proprietary or confidential. AGFD requests the following necessary elements of data

submittals: 1) electronic format, 2) geographic locations of biological observations including projected or geographic coordinate system and datum, 3) attributes defining observational data, 4) metadata and 5) monitoring reports (preferably in PDF format).

Self-Reporting of Incidental Findings

Field personnel at wind energy can augment information from operations monitoring programs by reporting incidental findings of dead or injured bats and birds. Orloff and Flannery (1992) provide guidance and template data sheets for self-reporting monitoring programs, which are typically implemented in collaboration with USFWS. The Avian Powerline Interaction Committee (APLIC, 2006) also offers suggestions on developing avian fatality reporting programs by trained field personnel. While not part of a systematic data collection effort, incidental observation data from trained workers who record and report bat and bird carcasses discovered in the project area can supplement fatality data from the standard operations monitoring studies. If such incidental observations are to be included in the data analysis and monitoring reports, researchers should coordinate closely with field personnel collecting the data, establish criteria for which self-reported data are appropriate for inclusion, and fully describe the criteria and protocol for incidental observation data collection in the monitoring reports.

REFERENCES

- Able, K. P., and S. A. Gauthreaux, Jr., *Quantification of Nocturnal Passerine Migration with a Portable Ceilometer*, Condor, Volume 77, 1975, pp. 92–96.
- Anderson, R. L., M. Morrison, K. Sinclair, and D. Strickland, *Studying Wind Energy/Bird Interactions: A Guidance Document*, National Wind Coordinating Committee, Washington, D.C., 1999. Available at:

www.nationalwind.org/publications/wildlife/avian99/Avian_booklet.pdf.

- Anderson, R. L., J. Tom, N. Neumann, J. Cleckler, and J. A. Brownell, Avian Monitoring and Risk Assessment at Tehachapi Pass Wind Resource Area, California, 1995, progress report to the California Energy Commission, CEC-700-95-001, 1995.
- Anderson, R. L., J. Tom, N. Neumann, W. P. Erickson, M. D. Strickland, M. Bourassa, K. J. Bay, and K. J. Sernka, Avian Monitoring and Risk Assessment at the San Gorgonio Wind Resource Area, National Research Energy Laboratory, Golden, Colorado, NREL/SR-500-38054, 2005.
- Arnett, E. B., A Preliminary Evaluation on the Use of Dogs to Recover Bat Fatalities at Wind Energy Facilities, Wildlife Society Bulletin, Volume 34, Issue 5, 2006.
- Arnett, E. B. (technical ed.), Relationships Between Bats and Wind Turbines in Pennsylvania and West Virginia: An Assessment of Bat Fatality Search Protocols, Patterns of Fatality, and Behavioral Interactions with Wind Turbines, Bat Conservation International, Austin, Texas, 2005.
- Arnett, E. B., D. B. Inkley, D. H. Johnson, R. P. Larkin, S. Manes, A. M. Manville, J. R. Mason, M. L. Morrison, M. D. Strickland, and R. Thresher. 2007. *Impacts of Wind Energy Facilities on Wildlife and Wildlife Habitat*, Wildlife Society Technical Review 07-2. The Wildlife Society, Bethesda, Maryland, USA.
- Arnett, E. B., K. Brown, W. P. Erickson, J. Fiedler, T. H. Henry, G. D. Johnson, J. Kerns, R. R. Kolford, C. P. Nicholson, T. O'Connell, M. Piorkowski, and R. Tankersley, Jr., *Patterns of Fatality of Bats at Wind Energy Facilities in North America*, Journal of Wildlife Management, Volume 71, 2007.
- Avian Power Line Interaction Committee, Suggested Practices for Avian Protection on Power Lines: The State of the Art in 2006, Edison Electric Institute, Avian Power Line Interaction Committee, and California Energy Commission, Washington, D.C. and Sacramento, California, 2006. Available at:
 - www.aplic.org/SuggestedPractices2006(LR).pdf.
- California Bat Working Group, *Guidelines for Assessing and Minimizing Impacts to Bats at Wind Energy Development Sites in California*, September 2006. Available at: www.wbwg.org/Papers/CBWG%20wind%20energy%20guidelines.pdf.
- California Energy Commission and California Department of Fish and Game. 2007. *California Guidelines for Reducing Impacts to Birds and Bats from Wind Energy Development*. Commission Final Report. California Energy Commission, Renewables Committee, and Energy Facilities Siting Division, and California Department of Fish and Game, Resources Management and Policy Division. CEC-700-2007-008-CMF.
- Desholm, M., *Thermal Animal Detection System (TADS): Development of a Method for Estimating Collision Frequency of Migrating Birds at Offshore Wind Turbines*, National Environmental Research Institute, Technical Report, Volume 440, 2003, p. 27. Available at: www2.dmu.dk/1_viden/2_Publikationer/3_fagrapporter/rapporter/FR440.pdf.

Erickson, W. P., *Example Impact Assessment Methods at Wind Projects*, presentation at Toward Wildlife-Friendly Wind Power: a Focus on the Great Lakes, June 27–29, 2006, Toledo, Ohio. Available at:

www.fws.gov/midwest/greatlakes/windpowerpresentations/erickson.pdf.

- Erickson, W. P., J. Jeffrey, K. Kronner, and K. Bay, Stateline Wind Project Wildlife Monitoring Annual Report, Results for the Period July 2001 – December 2002, report submitted to FPL Energy, the Oregon Office of Energy, and the Stateline Technical Advisory Committee, 2003.
- Erickson, W. P., K. Kronner, and B. Gritski, *Nine Canyon Wind Power Project Avian and Bat Monitoring Report*, prepared for Nine Canyon Technical Advisory Committee Energy Northwest, Western Ecosystem Technology, Cheyenne, Wyoming, USA, 2003. Available at <u>http://www.west-inc.com/reports/nine_canyon_monitoring_final.pdf</u>.
- Erickson, W. P., M. D. Strickland, G. D. Johnson, and J. Shaffer, *Protocol for Investigating Displacement Effects of Wind Facilities on Grassland Songbirds*, peer-reviewed technical publication prepared for the National Wind Coordinating Committee, 2007.
- Evans, W. R., "Applications of Acoustic Bird Monitoring for the Wind Power Industry," Proceedings from the National Avian-Wind Power Planning Meeting III, San Diego, California, May 1998, LGL, Ltd., Environmental Research Associates, King City, Ontario, June 2000.
- Evans, W. R., Y. Akashi, N. S. Altman, and A. M. Manville, 2007, *Response of Night-Migrating Birds in Cloud to Colored and Flashing Light*, a report to the Communications Tower Working Group, January 2007. Available from author by correspondence (e-mail: <u>wrevans@clarityconnect.com</u>).
- Farnsworth, A., S. A. Gauthreaux, Jr., and D. Van Blaricom, A Comparison of Nocturnal Call Counts of Migrating Birds and Reflectivity Measurements on Doppler Radar, Journal of Avian Biology, Volume 35, 2004, pp. 365–369.
- Gauthreaux, S. A., Jr., A Portable Ceilometer Technique for Studying Low Level Nocturnal Migration, Journal of Field Ornithology, Volume 40, 1969, pp. 309–319.
- Gauthreaux, S. A., Jr., *Radar, Electro-optical, and Visual Methods of Studying Bird Flight near Transmission Lines*, Electric Power Research Institute, Palo Alto, California, 1985.
- Gauthreaux, S. A., Jr., and C. G. Belser, *Radar Ornithology and Biological Conservation*, Auk, Volume 120, 2003, pp. 266–277.
- Hoffman, S. W., J. P. Smith, and T. D. Meehan. Breeding grounds, winter ranges, and migratory routes of raptors in the mountain West. Journal of Raptor Research, Volume 36, 2002, 97-110.
- Horn, J., T. H. Kunz, and E. B. Arnett, *Interactions of Bats with Wind Turbines Based on Thermal Infrared Imaging*, Journal of Wildlife Management, Volume 71, 2008.
- Howell, J. A., and J. Noone, *Examination of Avian Use and Mortality at a U.S. Windpower Wind Energy Development Site, Solano County, California*, final report to Solano County Department of Environmental Management, Fairfield, CA, 1992.
- Hunt, W. G., A Pilot Golden Eagle Population Project in the Altamont Pass Wind Resource Area, California, prepared by The Predatory Bird Research Group, University of California, Santa Cruz, for The National Renewable Energy Laboratory, Golden, Colorado, 1995.

- Hunt, W. G., Golden Eagles in a Perilous Landscape: Predicting the Effects of Mitigation for Wind Turbine Blade-Strike Mortality, California Energy Commission report, P500-02-043F, Sacramento, California, 2002.
- Hunt, W. G., R. E. Jackman, T. L. Brown, and L. Culp, A Population Study of Golden Eagles in the Altamont Pass Wind Resource Area: Population Trend Analysis 1994–1997, report to the National Renewable Energy Laboratory, Subcontracts XAT-6-16459-01 to the Predatory Bird Research Group, University of California, Santa Cruz, 1999.
- Johnson, G. D., "A Review of Bat Impacts at Wind Farms in the U.S.," *Proceedings of Wind Energy and Birds/Bats Workshop: Understanding and Resolving Bird and Bat Impacts, Washington, DC, May 17–19, 2004*, prepared by RESOLVE, Inc., Washington, D.C., September 2004. Available at:

www.awea.org/pubs/documents/WEBBProceedings9.14.04%5BFinal%5D.pdf.

- Johnson, G. D., W. P. Erickson, M. D. Strickland, M. F. Shepherd, and D. A. Shepherd, *Final Report: Avian Monitoring Studies at the Buffalo Ridge, Minnesota Wind Resource Area: Results of a 4-Year Study*, prepared for Northern States Power, Minnesota, by Western EcoSystems Technology, Inc., September 22, 2000.
- Johnson, G. D., W. P. Erickson, M. D. Strickland, M. F. Shepherd, D. A. Shepherd, and S. A. Sarappo, Mortality of Bats at a Large-scale Wind Power Development at Buffalo Ridge, Minnesota, American Midland Naturalist 150:332-342, 2003.
- Kerlinger, P., How Birds Migrate, Stackpole Books, Mechanicsburg, Pennsylvania, 1995.
- Kerlinger, P., Attraction of Night Migrating Birds to FAA and Other Types of Lights, Proceedings of the: Onshore Wildlife Interactions with Wind Developments: Research Meeting V, Lansdowne, Virginia, November 3–4, 2004, prepared for the Wildlife Subcommittee of the National Wind Coordinating Committee by RESOLVE, Inc., Washington, D.C., 2004.
- Kerlinger, P. R., *Phase I Risk Assessment for Wind Power Facilities*, Proceedings of the Onshore Wildlife Interactions with Wind Developments: Research Meeting V, Lansdowne, Virginia, November 3–4, 2004, prepared for the Wildlife Subcommittee of the National Wind Coordinating Committee by RESOLVE, Inc., Washington, D.C., 2005.
- Kerlinger, P., R. Curry, L. Culp, A. Jain, C. Wilkerson, B. Fischer, and A. Hasch, Post-Construction Avian and Bat Fatality Monitoring Study for the High Winds Power Project, Solano County, California: Two Year Report, prepared for High Winds, LLC and FPL Energy by Curry & Kerlinger, LLC, April 2006.
- Kerlinger, P., and F. R. Moore, *Atmospheric Structure and Avian Migration*, Current Ornithology, Volume 6, 1989, pp. 109–142.
- Kerns, J., W. P. Erickson, and E. B. Arnett, *Bat and Bird Fatality at Wind Energy Facilities in Pennsylvania and West Virginia*, in E. B. Arnett (ed.), Relationships between Bats and Wind Turbines in Pennsylvania and West Virginia: An Assessment of Bat Fatality Search Protocols, Patterns of Fatality, and Behavioral Interactions with Wind Turbines, final report submitted to the Bats and Wind Energy Cooperative, Bat Conservation International, Austin, Texas, 2005, pp. 24–95. Available at:

www.batcon.org/wind/BWEC%202005%20Annual%20Report.pdf

Kunz, T. H., *Roosting Ecology of Bats*, in T. H. Kunz (ed.), Ecology of Bats, Plenum Press, New York, 1982, pp. 1–55.

Kunz, T. H., Wind Power: Bats and Wind Turbines, Proceedings of the Wind Energy and Birds/Bats Workshop: Understanding and Resolving Bird and Bat Impacts, Washington, D.C., May 18–19, 2004, prepared by RESOLVE, Inc., Washington, D.C., September 2004. Available at:

www.awea.org/pubs/documents/WEBBProceedings9.14.04%5BFinal%5D.pdf.

- Kunz, T. H., E. B. Arnett, W. P. Erickson, A. R. Hoar, G.D. Johnson, R. P Larkin, M. D. Strickland, R. W. Thresher, and M. D. Tuttle. *Ecological Impacts of Wind Energy Development on Bats: Questions, Research*, Frontiers in Ecology and the Environment, Volume 5, Issue 6, 2007, pp. 315–324.
- Kunz, T. H., E. B. Arnett, B. Cooper, W. P. Erickson, R. P. Larkin, T. Mabee, M. L. Morrison, M. D. Strickland, and J. M. Szewczak, *Methods and Metrics for Assessing Impacts of Wind Energy Development on Nocturnally Active Birds and Bats*, 2007.
- Kunz, T. H., C. R. Tidemann, and G. C. Richards, *Capturing Mammals: Small Volant Mammals*, in D. E. Wilson, F. R. Cole, J. D. Nichols, R. Rudran, and M. S. Foster (eds.), Measuring and Monitoring Biological Diversity: Standard Methods for Mammals, Smithsonian Institution Press, Washington, D.C., 1996, pp. 22–146.
- Latta, B., et al., Bird Fatality Study at Altamont Pass Wind Resource Area October 2005 to September 2007: Draft Report. Prepared by; Altamont Pass Avian Monitoring Team; Jones & Stokes, Inc., BioResource Consultants Inc, University of California at Santa Cruz, Predatory Bird Research Group. Prepared for: Alameda County Scientific Review Committee, Altamont Pass Wind Resource Area. January 25, 2008.
- Lausen, C., E. Baerwald, J. Gruver, and R. Barclay, *Bats and Wind Turbines: Pre-Siting and Pre-Construction Survey Protocols*, in M. Vonhof (ed.), Handbook of Inventory Methods and Standard Protocols for Surveying Bats in Alberta, Appendix 5. Alberta Sustainable Resource Development, Fish and Wildlife Division, Edmonton, Alberta, 2002, Revised 2005, 2006. Available at: www.wbwg.org/Papers/TurbineProtocol15May06R.pdf.
- Leddy, K. L., K. F. Higgins, and D. E. Naugle, *Effects of Wind Turbines on Upland Nesting Birds in Conservation Reserve Program Grasslands*, Wilson Bulletin, Volume 111, 1999, pp. 100–104.
- Mabee, T. J, J. H. Plissner, B. A. Cooper, R. H. Day, A. Prichard, and A. Gall, *Designing Radar Studies of Nocturnal Bird Migration at Wind Energy Projects*, Power Point presentation at the Wildlife Workgroup Research Meeting VI, November 14–16, 2006, San Antonio, TX, 2006. Available at: <u>www.nationalwind.org/events/wildlife/2006-3/default.htm</u>.
- McCrary, M. D., R. L. McKernan, R. E. Landry, W. D. Wagner, and R. W. Schreiber, Nocturnal Avian Migration Assessment of the San Gorgonio Wind Resource Study Area, Spring 1982, report prepared for Research and Development, Southern California Edison Company, 1983.
- Morrison, M., *Avian Risk and Fatality Protocol*, National Research Energy Laboratory, Golden, Colorado, NREL/SR-500-24997, November 1998. Available at: www.nrel.gov/docs/fy99osti/24997.pdf.
- Morrison, M., *Searcher Bias and Scavenging Rates in Bird/Wind Energy Studies*, National Research Energy Laboratory, Golden, Colorado, NREL/SR-500-30876, June 2002. Available at: www.nrel.gov/docs/fy990sti/24997.pdf.

National Wind Coordinating Committee, *Mitigation Toolbox*, compiled by NWCC Mitigation Subgroup & Jenny Rectenwald, Consultant, National Wind Coordinating Committee, Washington, D.C., May 2007. Available at:

www.nationalwind.org/publications/wildlife/Mitigation_Toolbox.pdf.

- National Wind Coordinating Committee, *Wind Turbine Interactions with Birds and Bats: A Summary of Research Results and Remaining Questions. Fact sheet: Second Edition*, National Wind Coordinating Committee, Washington, D.C., 2004. Available at: www.nationalwind.org/publications/wildlife/wildlife_factsheet.pdf.
- Norvell, R. E., F. P. Howe, and J. R. Parrish, A Seven-Year Comparison of Relative Abundance and Distance-Sampling Methods, Auk, Volume 120, 2003, pp. 1013–1028.
- O'Farrell, M. J., B. W. Miller, and W. L. Gannon, *Qualitative Identification of Free-Flying Bats* Using the Anabat Detector, Journal of Mammalogy, Volume 80, 1999, pp. 11–23.
- Orloff, S., and A. Flannery, *Wind Turbine Effects on Avian Activity, Habitat Use, and Mortality in Altamont Pass and Solano County WRAs*, prepared for the California Energy Commission by BioSystems Analysis, Inc., Tiburon, California, CEC-700-92-001, 1992.
- Orloff, S., and A. Flannery, *A Continued Examination of Avian Mortality in the Altamont Pass Wind Resource Area*, final report to the California Energy Commission by BioSystems Analysis, Inc., Tiburon, CA, CEC-P700-96-004CN, 1996.
- O'Shea, T. J., and M. A. Bogan (eds.), *Monitoring Trends in Bat Populations of the United States and Territories: Problems and Prospects*, U.S. Geological Survey, Biological Resources Discipline, Information and Technology Report, USGS/BRD/ITR-2003-003, 2003.
- Pendelton, G. W., Effects of Sampling Strategy, Detection Probability, and Independence of Counts on the Use of Point Counts, in C. J. Ralph, J. R. Sauer, and S. Droege (eds.), Monitoring Bird Populations by Point Counts, U.S. Department of Agriculture, Forest Service general technical report, PSW-GTR-149, 1995, pp.131–133.
- Philibert, H., G. Wobeser, and R.G. Clark, *Counting Dead Birds: Examination of Methods*, Journal of Wildlife Diseases, Vol. 29:284-289, 1993.
- Pierson, E. D., M. C. Wackenhut, J. S. Altenbach, P. Bradley, P. Call, D. L. Genter, C. E. Harris, B. L. Keller, B. Lengus, L. Lewis, B. Luce, K. W. Navo, J. M. Perkins, S. Smith, and L. Welch, *Species Conservation Assessment and Strategy for Townsend's Big-Eared Bat* (Corynorhinus townsendii townsendii *and* Corynorhinus townsendii pallescens), Idaho Conservation Effort, Idaho Department of Fish and Game, Boise, Idaho, 1999. Available at the Western Bat Working Group Web site: <u>www.wbwg.org</u>.
- Racey, P. A., and A. C. Entwistle, *Life History and Reproductive Strategies of Bats*, in E. G. Crighton and P. H. Krutzsch (eds.), Reproductive Biology of Bats, Academic Press, New York, 2000, pp. 363–414.
- Rainey, W. E., M. E. Power, and S. M. Clinton, *Temporal and Spatial Variation in Aquatic Insect Emergence and Bat Activity in a Restored Floodplain Wetland*, Consumnes Research Group: Final Report, California Bay-Delta Authority Ecosystem Restoration Program and National Fish & Wildlife Foundation, 2006. Available at: <u>baydelta.ucdavis.edu/files/crg/reports/AquaticInsectBat_Raineyetal2006.pdf</u>

- Ralph, C. J., S. Droege, and J. R. Sauer, *Managing and Monitoring Birds Using Bird Point Counts: Standards and Applications*, in J. R. Sauer, S. Droege (eds.), Monitoring Bird Populations by Point Counts, general technical report PSW-GTR-149, Albany, California, Southwest Research Station, Forest Service, U.S. Department of Agriculture, 1995.
- Ralph, C. J., G. R. Geupel, P. Pyle, T. E. Martin, and D. F. DeSante, *Handbook of Field Methods for Monitoring Landbirds*, general technical report PSW-GTR-144, Albany, California, Pacific Southwest Research Station, Forest Service, U.S. Department of Agriculture, 1993. Available at: <u>www.fs.fed.us/psw/publications/documents/gtr-144/</u>.
- Reynolds, D. S., *Monitoring the Potential Impact of a Wind Development Site on Bats in the Northeast*, Journal of Wildlife Management, Volume 70, 2006, pp. 1219–1227.
- Richardson, W. J., Bird Migration and Wind Turbines: Migration Timing, Flight Behavior, and Collision Risk, National Avian – Wind Power Planning Meeting III Proceedings, San Diego, California, May 1998, LGL Ltd., Environmental Research Associates, King City, Ontario, Canada, 2000. Available at:

www.nationalwind.org/publications/wildlife/avian98/20Richardson-Migration.pdf.

- Rosenstock, S. S., D. R. Anderson, K. M. Giesen, T. Leukering, and M. F. Carter, Landbird Counting Techniques: Current Practices and an Alternative, Auk, Volume 119, 2002, pp. 46–53.
- Savard, J. L., and T. D. Hooper, *Influence of Survey Length and Radius Size on Grassland Bird Surveys by Point Counts at Williams Lake, British Columbia*, in C. J. Ralph, J. R. Sauer, S. Droege (eds.), Monitoring Bird Populations by Point Counts, general technical report PSW-GTR-149, Albany, California, Southwest Research Station, Forest Service, U.S. Department of Agriculture, 1995.
- Schmidt, E., A. J. Piaggio, C. E. Bock, and D. M. Armstrong, National Wind Technology Center Site Environmental Assessment: Bird and Bat Use and Fatalities – Final Report, NREL/SR-50032981, National Renewable Energy Laboratory, Golden, Colorado, 2003.
- Smallwood, K. S. *Estimating Wind Turbine-Caused Bird Mortality*. Journal Of Wildlife Management. Volume 71, Issue 8. 2007. pp. 2781-2791.
- Smallwood, K. S., and L. Neher, Repowering the APWRA: Forecasting and Minimizing Avian Mortality Without Significant Loss of Power Generation, California Energy Commission, Public Interest Energy Research Program preliminary report, CEC-500-2005-005, December 2004. Available at:

www.energy.ca.gov/2005publications/CEC-500-2005005/CEC-500-2005-005.PDF.

Smallwood, K. S., and C. G. Thelander, *Developing Methods to Reduce Bird Mortality in the Altamont Pass Wind Resource Area*, California Energy Commission Public Interest Energy Research Program final project report, CEC-500-2006-114, prepared by BioResource Consultants, August 2004. Available at:

www.energy.ca.gov/pier/final_project_reports/500-04-052.html.

- Smallwood, K. S., and C. Thelander, Bird Mortality at the Altamont Pass Wind Resource Area, March 1998–September 2001 Final Report, National Renewable Energy Laboratory, NREL/SR-500-36973, Golden, Colorado, 2005.
- Smith, J. P., and M. C. Neal. *Fall 2007 Raptor Migration Studies In The Grand Canyon of Arizona*, Hawk Watch International, Inc. 2008. Available at: <u>www.hawkwatch.org/publications/Technical%20Reports/Grand%20Canyon%20Report%</u> <u>202007.pdf</u>

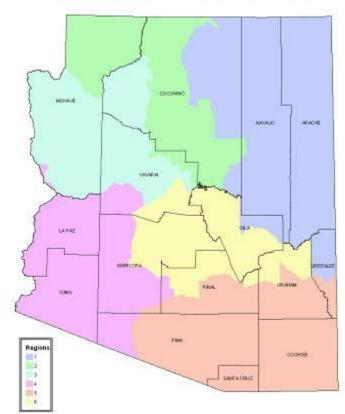
- Strickland, M. D., W. M. Block, W. L. Kendall, and M. L. Morrison, Wildlife Study Design, Springer Series on Environmental Management, Springer Verlag, New York, New York, 2002.
- Strickland, M. D., W. P. Erickson, G. Johnson, D. Young, and R. Good, *Risk Reduction Avian Studies at the Foote Creek Rim Wind farm in Wyoming*, Proceedings of the National Avian-Wind Power Planning Meeting IV, Carmel, CA, May 16–17, 2000, National Wind Coordinating Committee, Washington, D.C., 2001, pp. 107–114.
- United States Fish and Wildlife Service, *Interim Guidelines to Avoid and Minimize Impacts from Wind Turbines*, Memorandum to Region Directors Regions 1-7 from the Deputy Director, May 13, 2003, Washington D.C., 2003.
- Watson, D. M., *The 'Standardized Search': An Improved Way to Conduct Bird Surveys*, Austral Ecology, Volume 28, Issue 5, 2003, p. 515.
- Williams, T. C., J. M. Williams, P. G. Williams, and P. Stokstad, Bird Migration Through a Mountain Pass Studied with High Resolution Radar, Ceilometers, and Census, Auk, Volume 118, Issue 2, 2001, pp. 389–403.
- Wobeser, G., and A. G. Wobeser, *Disappearance and Estimation of Mortality in a Simulated Die-off of Small Birds*, Journal of Wildlife Diseases, 28:548-554, 1992.

APPENDIX A: Contact Information for the Arizona Game and Fish Department Headquarters and Regions

Arizona Game and Fish Department

Headquarters 5000 W. Carefree Hwy Phoenix, AZ 85086 (602) 942-3000 **Project Evaluation Program**

5000 W. Carefree Hwy Phoenix, AZ 85086 (623) 236-7600 pep@azgfd.gov



Arizona Game and Fish Department Regions

Region 1

2878 E. White Mountain Blvd. Pinetop, AZ 85935 (928) 367-4281

Region 2

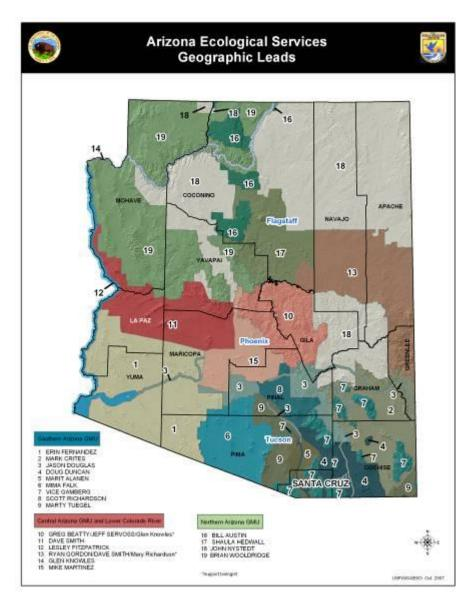
3500 S. Lake Mary Rd. Flagstaff, AZ 86001 (928) 774-5045 **Region 3** 5325 N. Stockton Hill Rd. Kingman, AZ 86409 (928) 692-7700

Region 4 9140 E. 28th St. Yuma, AZ 85635 (928) 342-0091 **Region 5** 555 N. Greasewood Rd. Tucson, AZ 85745 (520) 628-5376

Region 6

7200 E. University Dr. Mesa, AZ 85207 (480) 981-9400

APPENDIX B: Contact Information for United States Fish and Wildlife Service Ecological Services Offices with Jurisdiction in Arizona



Phoenix Main Office

2321 W. Royal Palm Rd. Suite 103 Phoenix, AZ 85021 Phone: (602) 242-0210 Fax: (602) 242-2513

Tucson Sub-Office

201 N. Bonita Suite 141 Tucson, AZ 85745 Phone: (520) 670-6144 Fax: (520) 670-6155

Flagstaff Sub-Office

323 N. Leroux St. Suite 201 Flagstaff, AZ 86001 Phone: (928) 226-0614 Fax: (928) 226-1099

APPENDIX C: Guidelines for Installation and Monitoring of Meteorological Towers and their Associated Infrastructure

Met towers (whether temporary or permanent) and their associated infrastructure have the potential to cause avian and bat mortalities resulting from mid-flight strikes with the tower guy wires. Studies have shown guy-wired towers can cause four times more bird mortality than towers without wires (Young et al., 2003) (http://www.westguv inc.com/reports/fcr final mortality.pdf). While bats can also strike guy wires, the occurrence is much less frequent. In addition, the visibility of met towers is important for the safety of aircraft pilots at low flight elevations. To reduce the potential for bat and bird collisions, and to provide guidance for keeping pilots and personnel safe, AGFD has developed these recommendations:

- AGFD requests all *permanent* met towers be unguyed, free standing structures. If possible, AGFD also requests temporary met towers be unguyed, free standing structures.
- If guy wires are present, AGFD recommends the applicant attach Bird Flight Diverters (BFDs) **at 10-meter intervals along the length of each guy wire** (Note: There are several manufacturers of BFDs: TYCO, Preformed Line Products, Dulmison, etc.). Research shows the attachment of BFDs can reduce bird collisions by as much as 86-89% (Pope et al., 2006) (<u>http://www.chelanpud.org/documents/Burch_Final_Report_V1.pdf</u>).
- AGFD recommends all temporary towers are only on site for the minimum amount of time needed to monitor the wind resource. If towers are on site for more than 1 year, AGFD recommends carcass searches be implemented, especially during the bird migration period (see <u>Chapter 5</u>, <u>Post-construction Monitoring and Reporting</u>).
- If a temporary tower is going to become a permanent structure for the life of the project, AGFD recommends the tower(s) be included as part of the longer term (pre-construction and post-construction) monitoring program.
- AGFD recommends the applicant place acoustic monitoring stations on met towers in the proposed project area (Note: This will help collect bat activity information needed for pre-construction analysis). An acoustic monitoring station is defined as two AnaBat detectors, one at "ground level" (approximately 1.5 meters above ground) and the other with an elevated microphone, ideally within the future rotor swept zone, but not less than 30 meters high. Reynolds (2006) and Lausen (2006) provide detailed guidelines for detector deployment and operation. Rainey et al. (2006) provides an in depth discussion of acoustic monitoring systems. Acoustic monitoring should be intensified during bat migration periods (August 16 October 31). Acoustic data collection objectives should strive to collect as much acoustic information as is feasible across seasons with an emphasis on migration periods.
- Work with AGFD to determine the number of acoustic monitoring stations needed to adequately cover the project area. The number of acoustic stations will depend on project footprint and habitat complexity.
- When siting met towers, avoid habitat features that congregate wildlife such as water resources, habitat edges, etc.

AGFD Personnel Safety

- Low-level aerial flights can occur outside routine wildlife survey routes. GPS locations of all towers need to be provided to AGFD prior to construction to allow survey aircraft to avoid the towers. In addition, AGFD requests project proponents notify the Department when met towers are removed.
- For all monopole towers ≥ 50 feet tall, paint the top 30 feet of the tower in alternate orange and white paint. This does not apply to lattice towers or lit towers, both of which are more visible than monopoles.

APPENDIX D: Reporting Monitoring Data

Reporting is crucial in determining if wind projects have undergone accurate methods of understanding possible effects on biological resources in the area, whether impacts can be avoided and/or minimized, and whether mitigation measures were appropriate. Reports are most informative and comparable when they follow standard scientific reporting format and provide sufficient detail to allow agency and peer reviewers to evaluate the methods used, understand the basis for conclusions, and independently check conclusions. To that end, AGFD recommends that permitting agencies or project proponents report on the following, and in this order:

Report #1: Preliminary Site Screening

This report should include data from the initial reconnaissance visit as described in Chapter 2. Include information on the assessment of the potential for bats and birds to occur at the site and a preliminary evaluation of collision risk. This report should contain sufficient data to conclude with a data-driven framework the Category to which the potential project may be designated. Submit the report to AGFD for concurrence. This should be completed prior to the development and submittal of the pre-permitting study plan.

Information in this report should include but not be limited to:

- A description of the vegetation community and major topographical features.
- Information gathered from state and federal agencies on wildlife populations in the area including any Threatened and Endangered species, raptors, and significant bat populations (especially known migration and/or colonies).
- Any information on known or suspected migratory corridors for bats and birds.
- Analysis of potential impact and mitigation to avoid impacts to wildlife (possible direct, indirect, and cumulative effects).

Report #2: Preliminary Site Screening

Once the project category has been designated and the *Preliminary Site Screening Report* has been completed and AGFD and other appropriate agencies have agreed to its conclusions, project proponents should draft a study plan for measuring pre-construction data on bats and birds. The study plan should be drafted in coordination with, and submitted to, AGFD and appropriate federal agencies. Tables 1 and 2 in Chapter 3 should guide project proponents on types of data to collect and the duration the data needs to be collected, depending on which Category a project is deemed. Proponents should use the most current scientific data to determine methodologies for data collection as previously outlined in this chapter. Some of the data collected may include:

- *Bats:* acoustic detections, mist netting, roost surveys, and visual monitoring.
- *Birds:* bird use counts, migration counts, raptor nest searches, small bird counts, area searches, and/or winter bird counts.

Report #3- Annual reports of pre-construction data

Once a pre-construction study plan has been evaluated, AGFD recommends project proponents draft annual reports for ongoing pre-construction data collection and submit those within six

months from the last season data collection occurred. Information in the annual reports should include but not be limited to:

- A yearly/seasonal synthesis of bat and bird data separated out by technique used to measure these variables.
- A discussion of the effectiveness of the techniques and whether the study plan needs to be modified.
- A re-evaluation of the impact analysis.
- A discussion on mitigation measures should there be potential effects to wildlife.
- A discussion and/or justification of the Category chosen.

Report #4- Post Construction Monitoring plan:

Once permits are acquired for a wind project and sufficient information has been collected in the pre-construction phase, AGFD recommends project proponents develop a post-construction monitoring study plan. This monitoring plan should be developed in coordination with appropriate state and federal agencies. Table's 3 and 4 provide guidance on bat and survey techniques depending on project site category. Post-construction data should be directly comparable to pre-construction. Types of information needed in this monitoring plan may include:

- Methods to assess the effects of wind turbines on bat and bird populations and how those coincide with monitoring for the established triggers.
- *Bats:* carcass searches (with searcher efficiency trials), acoustic detections, mistnetting, roost surveys, visual monitoring (Table 3).
- *Birds:* carcass searches (with searcher efficiency trials), bird use counts, migration counts, raptor nest searches, small bird counts, area searches, winter bird counts (Table 4).

Report #5- Annual and Long Term Monitoring reports:

Once a post construction monitoring study plan has been developed, AGFD recommends project proponents draft an annual report for ongoing post-construction data collection. Annual reports should be yearly at first, then at intervals determined by the category to which the project belongs (see Tables 3 and 4). AGFD requests annual reports be submitted within six months from the last season's data collection. AGFD recommends project proponents submit an annual report of ongoing post-construction data. Annual reports should cover the full calendar year and include the following:

- Synthesis of bat and bird fatality and carcass search data.
- Comparison of these results to other areas.
- A discussion of the effectiveness of the techniques and whether aspects of monitoring need to be modified.
- A discussion on mitigation measures and whether they are sufficient to mitigate effects.

AGFD encourages project proponents make wildlife data publicly available. Making prepermitting and operations bat and bird data publicly available serves several important functions and would be a useful permit condition of all wind energy projects. Aside from facilitating maximum utility of results from bat and bird surveys, sharing the data may foster collaboration among individuals working on similar projects in various parts of the state. Operations monitoring reports and raw data have value as public documents because they facilitate the learning process for application on subsequent projects and can supplement baseline data for nearby new projects. Making raw data available to the public is useful in cumulative impact analyses and potentially provides an overview of trends. Additional study results from impact avoidance, minimization, and mitigation monitoring and adaptive management programs would similarly be useful to the public.

Where to Submit Bat and Bird Data and Reports

AGFD encourage data owners to share raw data and reports by submitting results to the Project Evaluation Program. Please e-mail a complete dataset with metadata and reports to pep@azgfd.gov or mail on a CD to the following address:

Arizona Game and Fish Department -WMHB Project Evaluation Program 5000 W. Carefree Highway Phoenix, AZ 85086

Please specify any viewing restrictions or applications required and any information that may be considered proprietary or confidential. AGFD requests the following necessary elements of data submittals: 1) electronic format, 2) geographic locations of biological observations including projected or geographic coordinate system and datum, 3) attributes defining observational data, 4) metadata and 5) monitoring reports (preferably in PDF format).

Self-Reporting of Incidental Findings

Field personnel at wind energy developments can augment information from operations monitoring programs by reporting incidental findings of dead or injured bats and birds. Orloff and Flannery (1992) provide guidance and template data sheets for self-reporting monitoring programs, which are typically implemented in collaboration with USFWS. The Avian Powerline Interaction Committee (APLIC, 2006) also offers suggestions on developing avian fatality reporting programs by trained field personnel. While not part of a systematic data collection effort, incidental observation data from trained workers who record and report bat and bird carcasses discovered in the project area can supplement fatality data from the standard operations monitoring studies. If such incidental observations are to be included in the data analysis and monitoring reports, researchers should coordinate closely with field personnel collecting the data, establish criteria for which self-reported data are appropriate for inclusion, and fully describe the criteria and protocol for incidental observation data collection in the monitoring reports.